


Science for a changing world

1:100 000-scale metric topographic map of Kooskia



30 X 60 MINUTE QUADRANGLE






Produced by the United States Geological Survey Compiled from USGS 1:24 000-scale topographic maps dated 1966. Planimetry revised from aerial photographs taken 1975, 1977, 1979, and other source data. Revised information not field checked. Map edited 1981

Projection and 10 000-meter grid, zone 11,
Universal Transverse Mercator
25 000-foot grid ticks based on Idaho coordinate system,
west zone. 1927 North America Datum
To place on the predicted North American Datum 1983 move the projection lines 14 meters north and 74 meters east There may be private inholdings within the boundaries of the National or State reservations shown on this map

CONTOUR INTERVAL 50 METERS SUPPLEMENTARY CONTOUR INTERVAL 10 METERS NATIONAL GEODETIC VERTICAL DATUM OF 1929


THIS MAP COMPLIES WITH NATIONAL MAP ACCURACY STANDARDS

FOR SALE BY U.S. GEOLOGICAL SURVEY, P.O. BOX 25286, DENVER, COLORADO, 80225



IZBN 0-607-17440-4

Topographic Map Symbols



A pamphlet describing topographic maps is available on request

