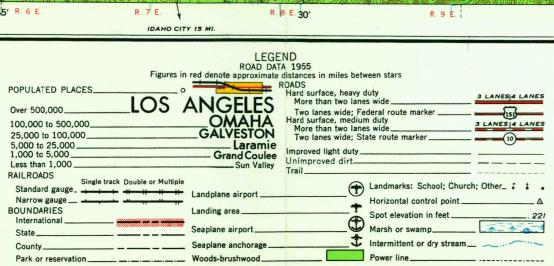
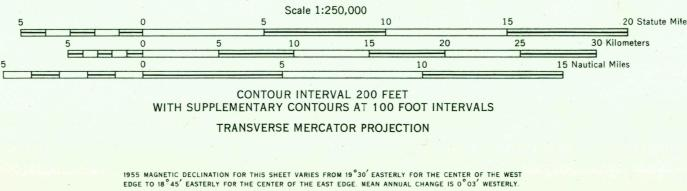


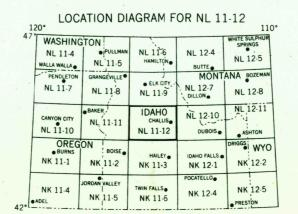
Prepared by the Army Map Service (CGSX), Corps of Engineers, U. S. Army, Washington, D. C. Compiled in 1957 by photogrammetric methods and from Idaho, 1:62,500, USGS, 1937-1954. Planimetric detail revised by photo-planimetric methods. Horizontal and vertical control by USC&GS, USGS and CE. Photography field annotated 1955. 100,000-foot grids based on Idaho coordinate system,

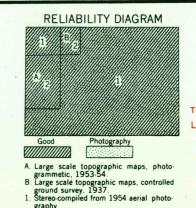
central and west zones 10,000-meter Universal Transverse Mercator grid ticks, zone 11, shown in blue





FOR SALE BY U. S. GEOLOGICAL SURVEY, DENVER 25, COLORADO OR WASHINGTON 25, D. C.





TOWNSHIP OR RANGE LINE LAND GRANT BOUNDARY __.._

Historical File

Topographic Division

SECTIONIZED TOWNSHIP 7 8 9 10 11 1 18 17 16 15 14 1 19 20 21 22 23 24 30 29 28 **2**7 26 25 31 32 33 34 35 36

CHALLIS, IDAHO