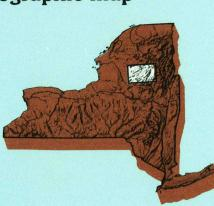


Raquette Lake NEW YORK

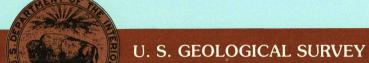
40014-F1-1M-100

1:100 000-scale metric topographic map



30 X 60 MINUTE QUADRANGLE SHOWING

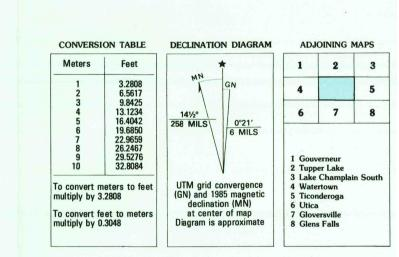
- Contours and elevations
- in meters
- Highways, roads and other manmade structures
- Water features
- Woodland areas
- Geographic names



Produced by the United States Geological Survey Compiled from USGS 1:24 000- and 1:62 500-scale topographic maps dated 1954. Planimetry revised from aerial photographs taken 1980-82 and other source data. Revised information not field checked. Map edited 1985 North American Datum of 1927 (NAD 27). Projection and 10 000-meter grid: Universal Transverse Mercator, zone 18 25 000-foot ticks: New York coordinate system, east zone The values of the shift between NAD 27 and North American Datum of 1983 (NAD 83) for 7.5-minute intersections are obtainable from National Geodetic Survey NADCON software Entire area lies within the Adirondack Park

There may be private inholdings within the boundaries of the National or State reservations shown on this map

CONTOUR INTERVAL 20 METERS NATIONAL GEODETIC VERTICAL DATUM OF 1929 ELEVATIONS SHOWN TO THE NEAREST METER THIS MAP COMPLIES WITH NATIONAL MAP ACCURACY STANDARDS



FOR SALE BY U.S. GEOLOGICAL SURVEY

## Topographic Map Symbols

Topographic Iviap	Syl	inois
Primary highway, hard surface		
Secondary highway, hard surface		
Light duty road, principal street, hard or improved surface		
Other road or street; trail	-	
Route marker: Interstate; U.S.; State		
Railroad: standard gage; narrow gage		
Bridge; overpass; underpass	<del>)</del>	<del></del>
Tunnel: road; railroad	$\rightarrow$ - $\leftarrow$	$\rightarrow \rightarrow - \leftarrow \leftarrow$
Built up area; locality; elevation		• 155
Airport; landing field; landing strip	-	
National boundary		
State boundary		
County boundary		
Civil township boundary		
National or State reservation boundary		
Land grant boundary		
U.S. public lands survey: range, township; section		
Range, township; section line: protracted		
Power transmission line; pipeline		
Dam; dam with lock		0
Cemetery; building		
Windmill; water well; spring	X	0 0~
Mine shaft; adit or cave; mine, quarry; gravel pit	- ✓	× ×
Campground; picnic area; U.S. location monument	X	*
Ruins; cliff dwelling		
Distorted surface: strip mine, lava; sand		
Contours: index; intermediate; supplementary	/	
Bathymetric contours: index; intermediate		
Stream, lake: perennial; intermittent	$\sim$	
Rapids, large and small; falls, large and small	<b>3</b>	<b>D</b> +
Area to be submerged; marsh, swamp		He Me.
Land subject to controlled inundation; woodland	THE STATE STATE SALES AND THE PARTY IN	
Corub: manarova		"He do to see

A pamphlet describing topographic maps is available on request RETURN TO:
USGS NND HISTORICAL MAP ARCHIVES