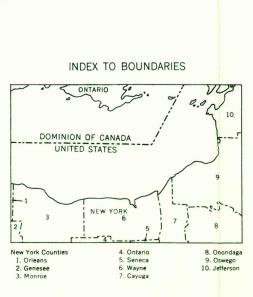
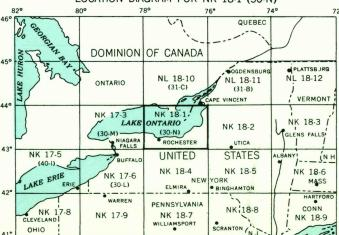
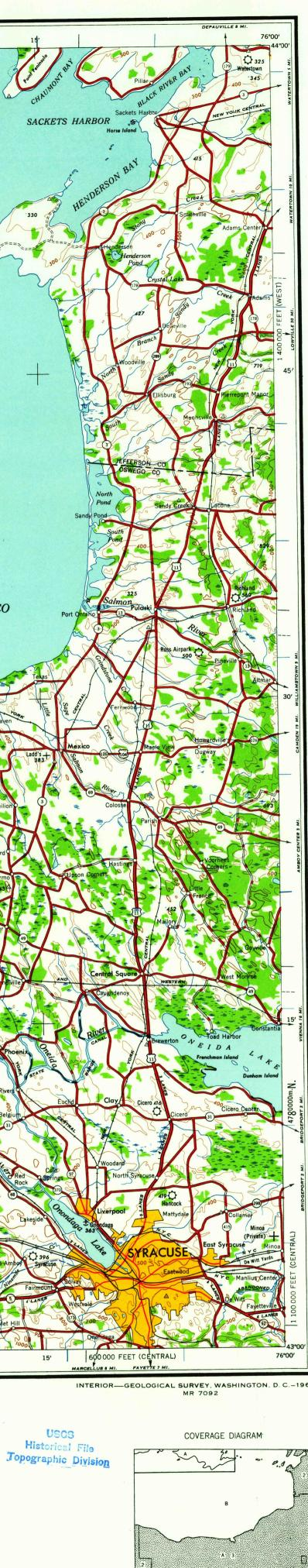


LEGEND ROAD DATA 1948			
POPULATED PLACES Small; Large built-up area O_		Hard surface, heavy duty road, more than two lanes wide	3 LANES 4 LANES
	BOSTON	Hard surface, heavy duty road, two lanes wide	-
	CHMOND	Hard surface, medium duty road, more than two lanes wide Hard surface, medium duty road,	3 LANES 4 LANES
25,000 to 100,000	ALEXANDRIA	two lanes wide	-
5,000 to 25,000	Marion	Loose surface, graded and drained road	_
1,000 to 5.000	Old Dominion	Dirt road; Trail	_ =====
1,000 or less	Stowell	Route markers: Federal; State	- =155==75=
RAILROADS Single track		Woodland	
Narrow gauge		Mine	*
BOUNDARIES International	Principal navigation	light 🖈 Falls; Rapids	Falls Rapids
		Intermittent stream	
County	Municipal or comme	rcial airfield_ 📿 Swamp, marsh	Star -
Park and reservation			
Horizontal control point &	Seaplane base	Tocks awash; Wharf, pier	Mud *
Spot elevation in feet 121	Seaplane anchorage	E ‡ Foreshore flats	Sand



ROCHESTER





U.S.G.S. \ TOPOGRAPHIC DIVISION NK 18-1 (30-N)

00131373

A. Large scale topographic maps, 1911-43, reliability good. B. Large scale Hydrographic Charts, 1937-46. Dates or aerial photography, 1, 1944; 2, 1942; 3, 1938.

COMPILATION METHODS

SEP 2 0 1961 ROCHESTER, UNITED STATES

3175