THREE PONDS MOUNTAIN, NEW YORK HAMILTON COUNTY 7.5 X 15 MINUTE SERIES (TOPOGRAPHIC) Moose Mountain Deverse Mountain VIy Mountain White Lake Mountain THREE PONDS MOUNTAIN, NEW YORK PROVISIONAL EDITION 1997 SCALE 1:25 000

1 CENTIMETER ON THE MAP REPRESENTS 250 METERS ON THE GROUND

CONTOUR INTERVAL 6 METERS

500

0

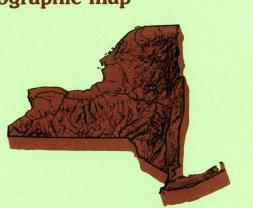
1000

0 INTERIOR—GEOLOGICAL SURVEY, RESTON, VIRGINIA—1999



## **Three Ponds Mountain NEW YORK**

1:25 000-scale metric topographic map



7.5 X 15 MINUTE QUADRANGLE

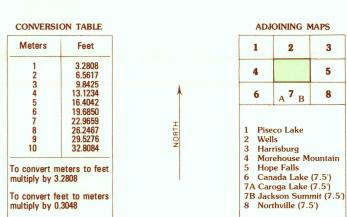
- SHOWING Contours and elevations
  - in meters
- Highways, roads and other manmade structures
- Water features
- Woodland areas
- Geographic names

U.S. Department of the Interior U.S. Geological Survey

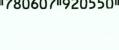
PROVISIONAL EDITION 1997

CONTOUR INTERVAL 6 METERS
NATIONAL GEODETIC VERTICAL DATUM OF 1929 CONTROL AND FIELD ESTABLISHED ELEVATIONS SHOWN TO THE NEAREST 0.1 METER
OTHER ELEVATIONS SHOWN TO THE NEAREST METER

THIS MAP COMPLIES WITH NATIONAL MAP ACCURACY STANDARDS



To convert feet to meters multiply by 0.3048



ROAD LEGEND

Interstate Route U. S. Route State Route

RECEIVED

SEP 3 0 1999 USGS NMD HISTORICAL MAP ARCHIVES

> PROVISIONAL MAP
> Produced from original
> manuscript drawings. Information shown as of date of photography.

FOR SALE BY U.S. GEOLOGICAL SURVEY P.O. BOX 25286, DENVER, COLORADO 80225



