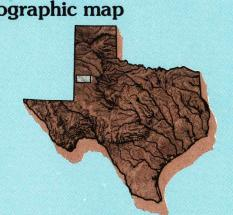


Brownfield TEXAS


1:100 000-scale metric topographic map



33102-A1-TM-10

## 30 X 60 MINUTE QUADRANGLE

- Contours and elevations
- in meters
- Highways, roads and other manmade structures
- inaminade structure
- Water features
- Woodland areas
- Geographic names
- Ocographic names



Produced by the United States Geological Survey
Compiled from USGS 1:24 000-scale topographic maps
dated 1965–1985. Planimetry revised from aerial

photographs taken 1982, 1983 and other source data. Revised information not field checked. Map edited 1985
1927 North American Datum (NAD 27). Projection and 10 000-meter grid: Universal Transverse Mercator, zone 13 25 000-foot ticks: Texas coordinate system north central zone


The difference between NAD 27 and North American Datum of 1983 (NAD 83) is too small to show at this scale. The values of the shift between the datums for 7.5 minute intersections are given in USGS Bulletin 1875

There may be private inholdings within the boundaries of the National or State reservations shown on this map

CONTOUR INTERVAL 5 METERS
NATIONAL GEODETIC VERTICAL DATUM OF 1929

ELEVATIONS SHOWN TO THE NEAREST METER

THIS MAP COMPLIES WITH NATIONAL MAP ACCURACY STANDARDS



9 29.5276
10 32.8084

To convert meters to feet multiply by 3.2808

To convert feet to meters multiply by 0.3048

UTM grid convergence (GN) and 1985 magnetic declination (MN)
Diagram is approximate

FOR SALE BY U.S. GEOLOGICAL SURVEY
DENVER COLORADO 80225, OR RESTON, VIRGINIA 22092
SS NAD HISTORICAL
AP ARCHIVES
AND A 1992

opographic Map Symbol

Primary highway, hard surface
Secondary highway, hard surface
Light duty road, principal street, hard or improved surface
Other road or street; trail
Route marker: Interstate; U. S.; State
Railroad: standard gage; narrow gage
Bridge; overpass; underpass
Tunnel: road; railroad
Built up area; locality; elevation
Airport; landing field; landing strip
National boundary
State boundary
County boundary
U. S. public lands survey: range, township; section
Range, township; section line: protracted
Power transmission line; pipeline
Dam; dam with lock
Cemetery; building
Windmill; water well; spring.
Mine shaft; adit or cave; mine, quarry; gravel pit
Campground; picnic area; U. S. location monument
I Aunis; cliff dwelling.
Distorted surface: strip mine, lava; sand.
Contours: index; intermediate; supplementary
Bathymetric contours: index; intermediate
Stream, lake: perennial; intermittent
Rapids, large and small; falls, large and small.
Area to be submerged; marsh, swamp
Land subject to controlled inundation; woodland
Scrub; mangrove.
Orchard; vineyard.

A pamphlet describing topographic maps is available on request