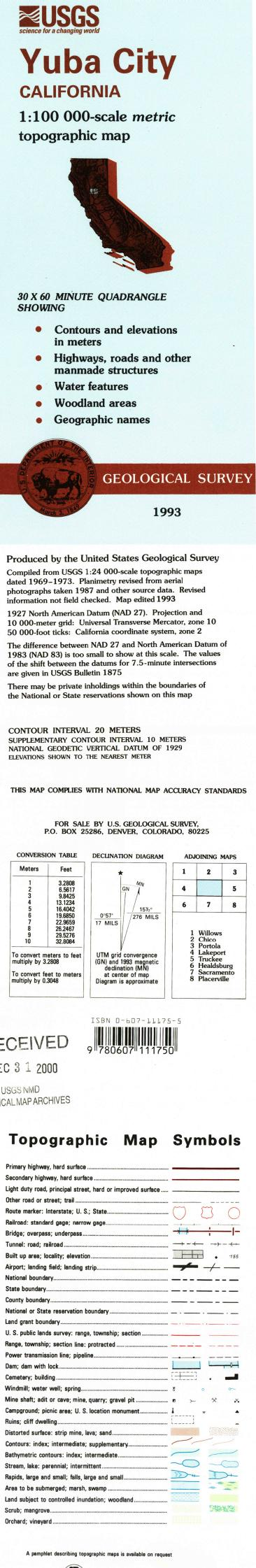
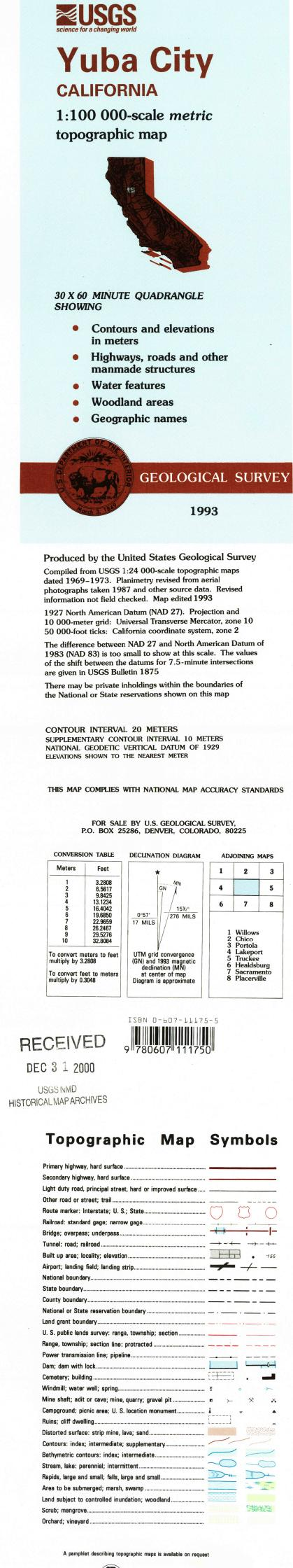
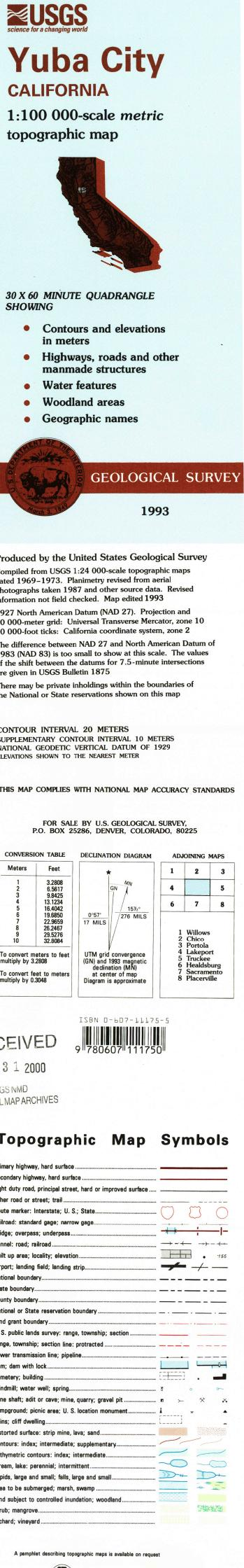


30 X 60 MINUTE SERIES (TOPOGRAPHIC) 67 **R 9 E** 121°00′

39°30′









R 9 E 121°00′ 67000mE YUBA CITY, CALIFORNIA 39121-A1-TM-100 1993

Meadow Vist

39°00′

