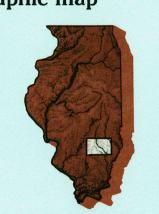


**Olney** ILLINOIS


1:100 000-scale metric topographic map



38088-E1-TM-10

30 X 60 MINUTE QUADRANGLE SHOWING


- Contours and elevations
- in meters
- Highways, roads and other manmade structures
- Water features
- Woodland areas
- Geographic names



Produced by the United States Geological Survey Compiled from USGS 1:24 000-scale topographic maps dated 1965-1985. Planimetry revised from aerial photographs taken 1981 and other source data. Revised information not field checked. Map edited 1986 Projection and 10 000-meter grid, zone 16, Universal Transverse Mercator 25 000-foot grid ticks based on Illinois coordinate system, east zone 1927 North American Datum To place on the predicted North American Datum 1983, move the projection lines 2 meters south and 5 meters east There may be private inholdings within the boundaries of

CONTOUR INTERVAL 10 METERS NATIONAL GEODETIC VERTICAL DATUM OF 1929 ELEVATIONS SHOWN TO THE NEAREST METER

THIS MAP COMPLIES WITH NATIONAL MAP ACCURACY STANDARDS



FOR SALE BY U. S. GEOLOGICAL SURVEY DENVER, COLORADO 80225, OR RESTON, VIRGINIA 22092

SEP 20 1988

A pamphlet describing topographic maps is available on request