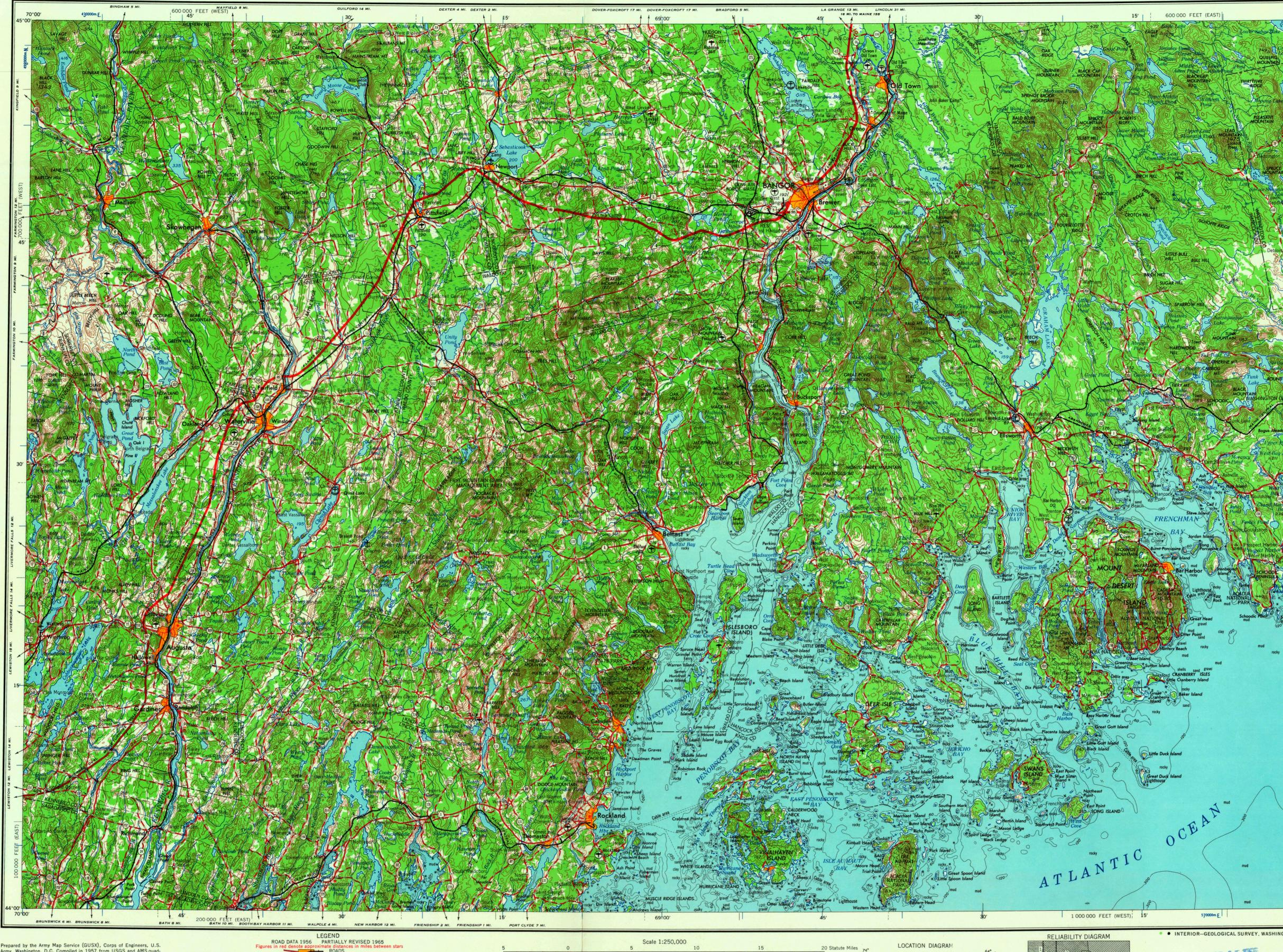
EASTERN UNITED STATES 1:250,000



Prepared by the Army Map Service (GUSX), Corps of Engineers, U.S. Army, Washington, D.C. Compiled in 1957 from USGS and AMS quad-rangles, 1:50,000 and 1:62,500, 1902-49. Coastal hydrography com-piled from USC&GS Charts, 1914-53. Horizontal and vertical control by USGS and USC&GS. Map field checked 1956. Limited revision by U.S. Geological Survey 1965 100,000-foot grids based on Maine coordinate system, east and west zones

10,000-meter Universal Transverse Mercator grid ticks, zone 19, shown in blue

POPULATED PLACES Over 500,000 ____ 100,000 to 500,000 ____

25,000 to 100,000 ____ Narrow gauge BOUNDARIES _____ _____

Seaplane airport Approximate road alinement

 ROAD DATA 1956
 PARTIALLI Inclusion of the setween stars

 Figures in red denote approximate distances in miles between stars

 ROADS

 BOSTON

 RICHMOND

 EVANSTON

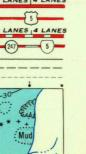
 Hialeah

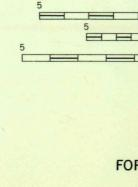
 Bar Harbor

 Fishkill

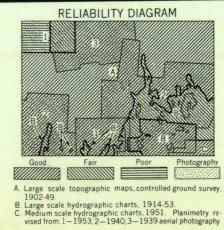
Landplane airport ______ Landmarks: School; Church; Other ___ t Landplane airport ______ Depth curve in feet ______ a Limit of danger; Reef _______ _ Rocks: Awash; Sunken

Intermittent or dry stream





0	Scale 1:25	10	15	20 Statute Mil	74	LOCATION DI	AGRAM
	5 10	15 20	25	30 Kilometers	47°	QUEBEC PRESQUE IS NL 19-4 NL 19-5	DANIADA DEL
	5	10		15 Nautical Miles	CAL		
	CONTOUR INTERVAL 50 FEET				SHERBRO	NL 197 NL 198 MAINE	NEW BRUNSWICK
	TRANSVERSE MERCATOR PROJECTION				VERMON NL 18-12	TED STATES BANGO	NL 1912 NOVA
1960 MAGNETIC DECLINATION FOR THIS SHEET VARIES FROM 18°00' WESTERLY FOR THE CENTER OF THE WEST EDGE TO 19°45' WESTERLY FOR THE CENTER OF THE EAST EDGE. MEAN ANNUAL CHANGE IS 0°01' EASTERLY.					NK 18-3	PORTLAND UBATH NK 19-1 NK 19-2 N.H.	
1960 MAGNETIC DECLINATION FOR THIS SHEET VARIES FROM 18°00' WESTERLY FOR THE CENTER OF THE WEST EDGE TO 19°45' WESTERLY FOR THE CENTER OF THE EAST EDGE. MEAN ANNUAL CHANGE IS 0°01' EASTERLY. FOR SALE BY U.S. GEOLOGICAL SURVEY, WASHINGTON, D.C. 20242							







COPY TOPOGRAPHIC DIVISION BANGOR, MAINE

1956 LIMITED REVISION 1965

- Martin -