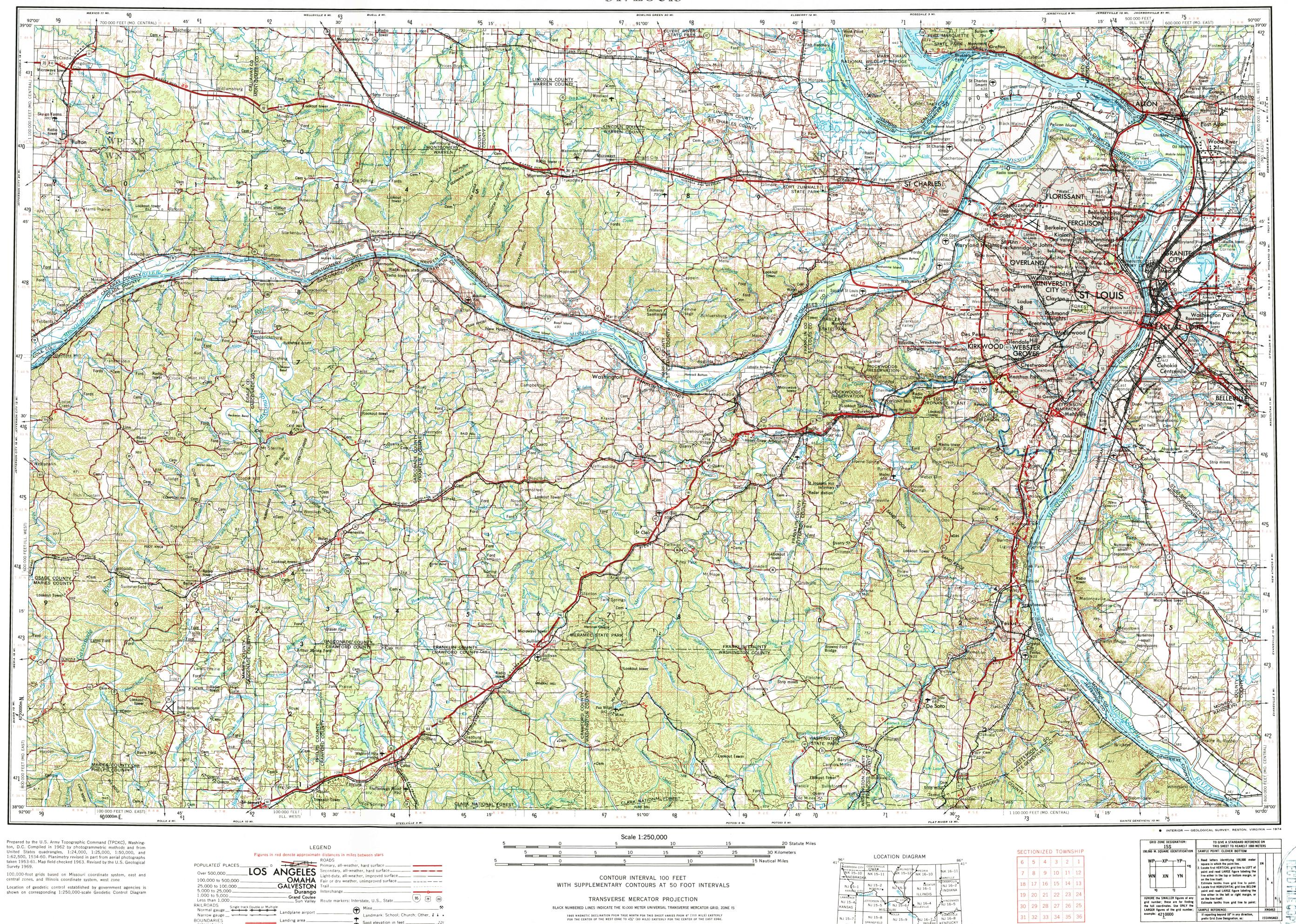
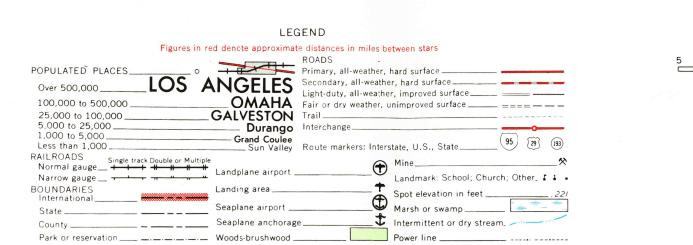
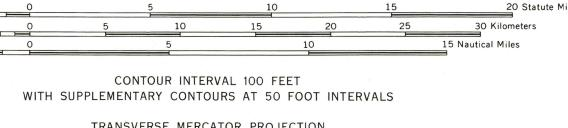
WESTERN UNITED STATES 1:250,000



Survey 1969.





	TR	ANSV	ERSE	EM	ERCA	TOR	Р	ROJE	стіс	ΟN		
UMBERED	LINES	INDICAT	E THE 1	0,000	METER	UNIVER	RSAL	TRANSV	ERSE N	MERCA	TOR GF	RID,

FOR SALE BY U.S. GEOLOGICAL SURVEY, DENVER, COLORADO 80225 OR RESTON, VIRGINIA 22092

96° 41°	LOCATION DIAGRAM					
NEBRASKA CIT NK 15-10 NEBRAS	NK 15-11	BURLINGTO		NK 16-11 DANVILLE		
NJ 15-1 KANSAS CITI	NJ 15-2 MOBERLY	NJ 45-B	DECATUR NJ 16-1 ILLINOIS	INDIANAPOLIS NJ 16-2 INDIANA		
LAWRENCE NJ 15-4 KANSAS	JEFFERSON CITY NJ 15-5 MISO	R NJ 15-6	NJ 16-4 BELLEVILLE	VINCENNES		
NJ 15-7	NJ 15-8 SPRINGFIELD	•ROLLA 🛷 NJ 15-9	NJ 16-7-	NJ 16-8 KENTUCKY		
OKLA NJ 15-10 36° 96°	NJ 15-11 HARRISON ARK	NJ 15-12	NJ 16-10 DYERSBURG	NJ 16-11 TENNESSEE NASHVILLE 86°		

SECTIONIZED TOWNSHIP									
6	5	4	3	2	1				
7	8	9	10	11	12				
18	17	16	15	14	13				
19	20	21	22	23	24				
30	29	28	27	26	25				
31	32	33	34	35	36				
h									

TOWNSHIP OR RANGE LINE LAND GRANT BOUNDARY



NJ 15-6