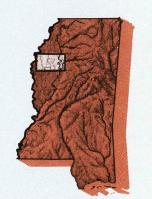
33090-E1-TM-100 Greenwood MISSISSIPPI-ARKANSAS

1:100 000-scale metric topographic map



30 X 60 MINUTE QUADRANGLE SHOWING


 Contours and elevations in meters

 Highways, roads and other manmade structures

Water features

Woodland areas

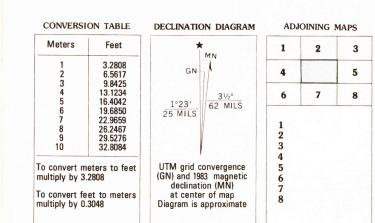
Geographic names



Produced by the United States Geological Survey Compiled from USGS 1:24 000 and 1:62 000-scale topographic maps dated 1957-1982. Planimetry revised from aerial photographs taken 1972-1976 and other source data. Revised information not field checked. Map edited 1983 Projection and 10 000-meter grid, zone 15, Universal Transverse Mercator 25 000-foot grid ticks based on Mississippi coordinate system, west zone and Arkansas coordinate system, south zone 1927 North American Datum To place on the predicted North American Datum 1983 move the projection lines 10 meters south and 9 meters east There may be private inholdings within the boundaries of

**CONTOUR INTERVAL 10 METERS** SUPPLEMENTARY CONTOUR INTERVAL 5 METERS NATIONAL GEODETIC VERTICAL DATUM OF 1929 ELEVATIONS SHOWN TO THE NEAREST METER

THIS MAP COMPLIES WITH NATIONAL MAP ACCURACY STANDARDS



FOR SALE BY U. S. GEOLOGICAL SURVEY RESTON, VIRGINIA 22092

Other road or street; trail... Route marker: Interstate; U.S.; State ... Tunnel: road; railroad..... Built up area; locality; elevation..... National or State reservation boundary.... Windmill; water well; spring...... Mine shaft; adit or cave; mine, quarry; gravel pit...... - >-Campground; picnic area; U.S. location monument ...... Ruins; cliff dwelling...... Distorted surface: strip mine, lava; sand ... Rapids, large and small; falls, large and small.....