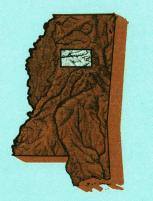


Grenada MISSISSIPPI


> 1:100 000-scale metric topographic map



33089-E1-TM-100

30 X 60 MINUTE QUADRANGLE SHOWING

- Contours and elevations
- in meters
- Highways, roads and other manmade structures
- Water features Woodland areas
- Geographic names




Produced by the United States Geological Survey Compiled from USGS 1:24 000-scale topographic maps dated 1972-1983. Planimetry revised from aerial photographs taken 1981 and other source data. Revised information not field checked. Map edited 1984

Projection and 10 000-meter grid, zone 16, Universal Transverse Mercator 25 000-foot grid ticks based on Mississippi coordinate system, east and west zones 1927 North American Datum To place on the predicted North American Datum 1983, move the projection lines 10 meters south and 6 meters east

There may be private inholdings within the boundaries of the National or State reservations shown on this map

CONTOUR INTERVAL 10 METERS NATIONAL GEODETIC VERTICAL DATUM OF 1929 ELEVATIONS SHOWN TO THE NEAREST METER

THIS MAP COMPLIES WITH NATIONAL MAP ACCURACY STANDARDS



FOR SALE BY U.S. GEOLOGICAL SURVEY

Light duty road, principal street, hard or improved surface Other road or street; trail...... Route marker: Interstate; U.S.; State ... Railroad: standard gage; narrow gage... Bridge; overpass; underpass..... Tunnel: road; railroad..... Windmill; water well; spring..... Campground; picnic area; U.S. location monument... Ruins; cliff dwelling...... Rapids, large and small; falls, large and small....

A pamphlet describing topographic maps is available on request