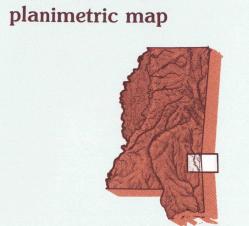



Waynesboro MISSISSIPPI-ALABAMA 1:100 000-scale



30 X 60 MINUTE QUADRANGLE SHOWING

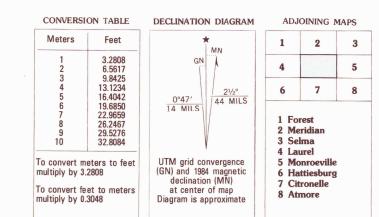
- Elevations in meters
- Highways, roads and other manmade structures
- Water features
- Woodland areas
- Geographic names



Produced by the United States Geological Survey Compiled from USGS 1:24 000-scale topographic maps dated 1963-1982. Planimetry revised from aerial photographs taken 1980 and other source data. Revised information not field checked. Map edited 1984

Projection and 10,000-meter grid, zone 16, Universal Transverse Mercator 25,000-foot grid ticks based on Mississippi coordinate system, east zone and Alabama coordinate system, west zone 1927 North American Datum To place on the predicted North American Datum 1983, move the projection lines 14 meters south and 3 meters east There may be private inholdings within the boundaries of the National or State reservations shown on this map

NATIONAL GEODETIC VERTICAL DATUM OF 1929 ELEVATIONS SHOWN TO THE NEAREST METER



FOR SALE BY U.S. GEOLOGICAL SURVEY RESTON, VIRGINIA 22092

Topographic Map Symbols

rimary highway, hard surface		
econdary highway, hard surface		
ight duty road, principal street, hard or improved surface		***************************************
ther road or street; trail	****	state one what they tree states
oute marker: Interstate; U.S.; State		
ailroad: standard gage; narrow gage		.——
ridge; overpass; underpass	\	 -
unnel: road; railroad		
uilt up area; locality; elevation		• 155
irport; landing field; landing strip	maghan _	_
ational boundary		
tate boundary		
ounty boundary		
lational or State reservation boundary		
and grant boundary		
.S. public lands survey: range, township; section		
ange, township; section line: protracted		
ower transmission line; pipeline		
am; dam with lock		0
emetery; building		
Vindmill; water well; spring	<u>*</u>	0~
Nine shaft; adit or cave; mine, quarry; gravel pit	v ≻	× ×
ampground; picnic area; U.S. location monument	*	A
uins; cliff dwelling		_
istorted surface: strip mine, lava; sand		
ontours: index; intermediate; supplementary		
athymetric contours: index; intermediate		
tream, lake: perennial; intermittent	\sim	
apids, large and small; falls, large and small	*	1
rea to be submerged; marsh, swamp		The Alle
and subject to controlled inundation; woodland	The state with the last way and the state of	
crub; mangrove		HERVIN THE

A pamphlet describing topographic maps is available on request RETURN TO:
USGS NMD HISTORICAL MAP ARCHIVES