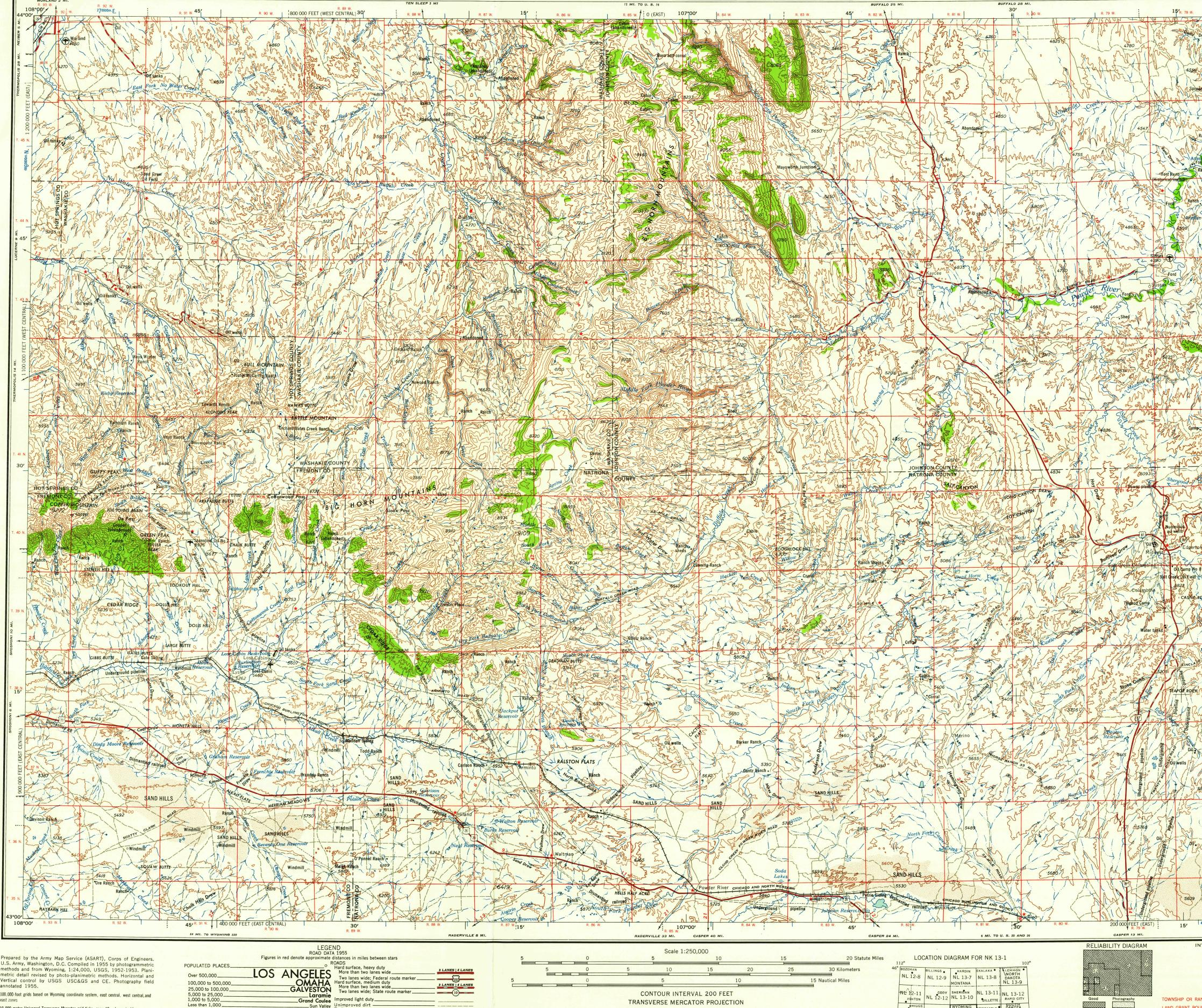
WESTERN UNITED STATES 1:250,000



Prepared by the Army Map Service (ASART), Corps of Engineers, U.S. Army, Washington, D.C. Compiled in 1955 by photogrammetric methods and from Wyoming, 1:24,000, USGS, 1952-1953. Planimetric detail revised by photo-planimetric methods. Horizontal and Vertical control by USGS USC&GS and CE. Photography field annotated 1955. 100,000-foot grids based on Wyoming coordinate system, east central, west central, and

east zones 10,000-meter Universal Transverse Mercator grid ticks, zone 13, shown in blue

Over 500,000 ____ 100,000 to 500,000_ 25,000 to 100,000 5,000 to 25,000 ____ 1,000 to 5,000 ____ Less than 1,000 ____ RAILROADS RAILROADS Standard gauge_ Standard gauge_ Standard gauge_ Standard gauge_ Standard gauge_ Standard gauge Standa International ____ Seaplane airport_ State_____ County____

__Sun Valley Landplane airport. Landing area _____ Dry lake____ Park or reservation _____ Woods-brushwood ____

nimproved dirt -----Landmarks: School; Church; Other_ 1 1 Horizontal control point ____ Spot elevation in feet _____ Marsh or swamp_____ alle de alle Intermittent or dry stream _____ Power line_

3 LANES | 4 LANES

3 LANES | 4 LANES


151

ARMINTO

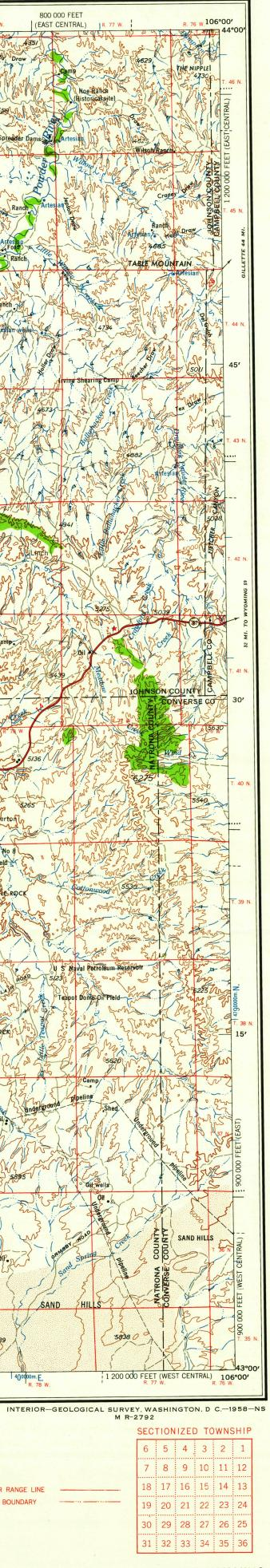
30 Kilometers ____ 15 Nautical Miles CONTOUR INTERVAL 200 FEET TRANSVERSE MERCATOR PROJECTION

1955 MAGNETIC DECLINATION FOR THIS SHEET VARIES FROM 16°00' EASTERLY FOR THE CENTER OF THE WEST EDGE TO 15°00' EASTERLY FOR THE CENTER OF THE EAST EDGE. MEAN ANNUAL CHANGE IS 0°03' WESTERLY. FOR SALE BY U. S. GEOLOGICAL SURVEY, DENVER 2, COLORADO OR WASHINGTON 25, D. C.

BOZEMAN NL 12-8	BILLINGS • NL 12-9	HARDIN NL 13-7 MONTANA	NL 13-8	NORTH DAKOTA NL 13-9
NE 12-11	NL 12-12	sheridan NL 13-10	NL 13-11 Gillette	NL 13-12 RAPID CITY
NK12-2	THERMOPOLIS NK 12-3	WYOMING NK 13-1 ARMINTO	NEWCASTLE NK 13-2	SOUTH DAKOTA HOT •SPRINGS NK 13-3
NK 12-5 PRESTON	NK 12-6	CASPER • NK 13-4	NK 13-5 TORRINGTON	NEBRASKA NK 13-6 Alliance
NK 12-8	NK 12-9	NK 13-7	NK 13-8 CHEYENNE	SCOTTSBLUFF NK 13-9



TOWNSHIP OR RANGE LINE ----LAND GRANT BOUNDARY



NK 13-1



ARMINTO, WYOMING