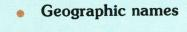



1:100 000-scale metric topographic map of Miami **FLORIDA**

> 30 X 60 MINUTE QUADRANGLE SHOWING

- Contours and elevations
- in meters
- Highways, roads and other manmade structures
- Water features
- Woodland areas



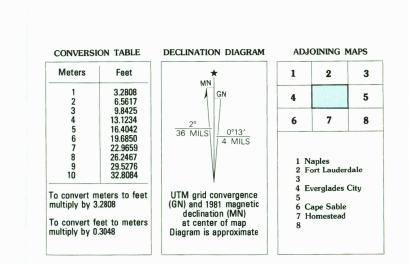


Produced by the United States Geological Survey in cooperation with the Soil Conservation Service Compiled from USGS 1:24 000-scale topographic maps dated 1955–1973 and orthophotomaps dated 1972–1973. Planimetry revised from aerial photographs taken 1979 and other source data. Revised information not field checked. Map edited 1981 Projection and 10 000-meter grid, zone 17: Universal Transverse Mercator. 25 000-foot grid ticks based on Florida coordinate system, east zone. 1927 North American Datum

To place on the predicted North American Datum 1983 move the projection lines 40 meters south and 22 meters west Offshore protraction survey data, shown in red, compiled by the Bureau of Land Management. Heavy lines indicate limits of BLM Outer Continental Shelf Official Protraction Diagram dated October 24, 1978. The protractions on this map are not for Federal leasing purposes; for such purposes, refer to the 1:250,000-scale OCS Official Protraction Diagrams available from the Bureau of Land Management Bureau of Land Management There may be private inholdings within the boundaries of the National or State reservations shown on this map

CONTOUR INTERVAL 5 METERS NATIONAL GEODETIC VERTICAL DATUM OF 1929 ELEVATIONS SHOWN TO THE NEAREST METER

THIS MAP COMPLIES WITH NATIONAL MAP ACCURACY STANDARDS



FOR SALE BY U. S. GEOLOGICAL SURVEY **RESTON, VIRGINIA 22092**

Secondary highway, hard surface Light duty road, principal street, hard or improved surface... Other road or street; trail Route marker: Interstate; U. S.; State.... Railroad: standard gage; narrow gage..... + | - |-Bridge; overpass; underpass...... Tunnel: road; railroad..... Built up area; locality; elevation.....

A pamphlet describing topographic maps is available on request

RETURN TO:

MMD HISTORICAL MAP ARCHIVES
USGS NATIONAL CENTER, MS-522
RESTON, VA 22092