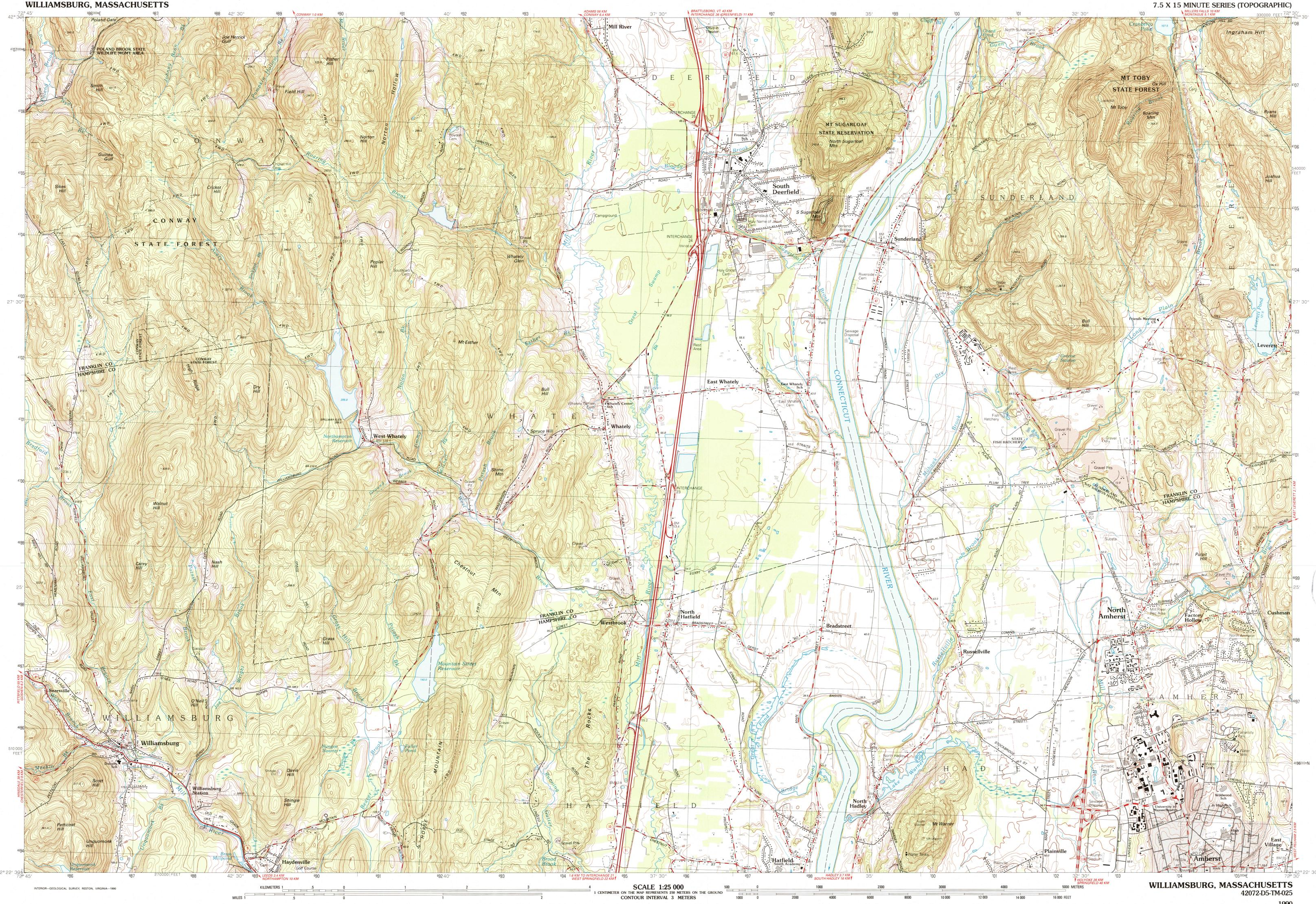
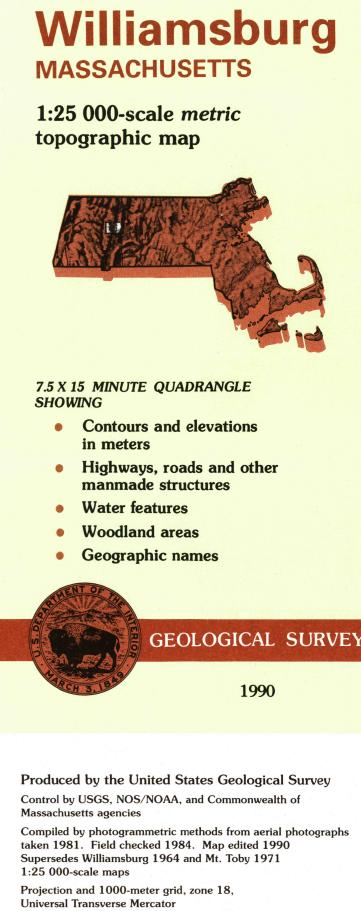
WILLIAMSBURG, MASSACHUSETTS





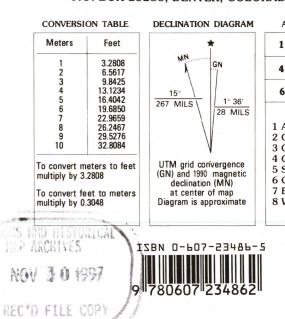


Projection and 1000-meter grid, zone 18, Universal Transverse Mercator 10,000-foot grid ticks based on Massachusetts coordinate system, mainland zone. 1927 North American Datum To place on the predicted North American Datum 1983, move the projection lines 5 meters south and 38 meters west as shown by dashed corner ticks There may be private inholdings within the boundaries of the National or State reservations shown on this map

CONTOUR INTERVAL 3 METERS NATIONAL GEODETIC VERTICAL DATUM OF 1929

CONTROL ELEVATIONS SHOWN TO THE NEAREST 0.1 METER OTHER ELEVATIONS SHOWN TO THE NEAREST 0.5 METER

THIS MAP COMPLIES WITH NATIONAL MAP ACCURACY STANDARDS FOR SALE BY U.S. GEOLOGICAL SURVEY P.O. BOX 25286, DENVER, COLORADO 8022



Topographic Map Symbols

| Primary highway, hard surface | _ |
|---|---|
| Secondary highway, hard surface | |
| Light-duty road, hard or improved surface | |
| Unimproved road; trail | |
| Route marker: Interstate; U. S.; State | (|
| Railroad: standard gage; narrow gage | |
| Bridge; drawbridge | |
| Footbridge; overpass; underpass | * |
| Built-up area: only selected landmark buildings shown | - 1 |
| House: barn; church; school; large structure | |
| Boundary: | |
| National, with monument | _ |
| State | |
| County, parish | |
| Civil township, precinct, district | |
| Incorporated city, village, town | |
| National or State reservation; small park | |
| Land grant with monument; found section corner | |
| U. S. public lands survey: range, township; section | |
| Range, township; section line: location approximate | |
| | |
| Fence or field line | |
| Power transmission line, located tower | |
| Dam; dam with lock | ann |
| Cemetery; grave | |
| Campground; picnic area; U. S. location monument | |
| Windmill; water well; spring | |
| Mine shaft; prospect; adit or cave | |
| Control: horizontal station; vertical station; spot elevation | _ |
| Contours: index; intermediate; supplementary; depression | |
| Distorted surface: strip mine, lava; sand | |
| Sounding; depth curve | - |
| Perennial lake and stream; intermittent lake and stream | |
| Rapids, large and small; falls, large and small | - me |
| Swamp; marsh | <u>بالل</u> د ـــــــــــــــــــــــــــــــــــ |
| Submerged marsh; land subject to controlled inundation | -11/ |
| Woodland; scattered trees | |
| Scrub; mangrove | |
| Orchard; vineyard | |
| | |
| | |

1990

