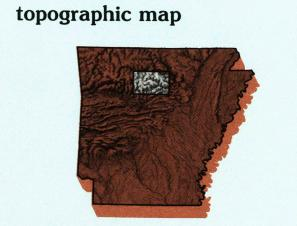


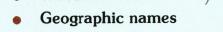
35092-E1-TM-100 **Mountain View ARKANSAS** 


1:100 000-scale metric



30 X 60 MINUTE QUADRANGLE SHOWING

- Contours and elevations
- in meters
- Highways, roads and other manmade structures
- Water features
- Woodland areas





Produced by the United States Geological Survey Compiled from USGS 1:24 000-scale topographic maps dated 1962-1981. Planimetry revised from aerial photographs taken 1980 and other source data. Revised information not field checked. Map edited 1983 Projection and 10 000-meter grid, zone 15, Universal Transverse Mercator 25 000-foot grid ticks based on Arkansas coordinate

system, north zone
1927 North American Datum
To place on the predicted North American Datum 1983, move
the projection lines 5 meters south and 14 meters east There may be private inholdings within the boundaries of the National or State reservations shown on this map

**CONTOUR INTERVAL 40 METERS** NATIONAL GEODETIC VERTICAL DATUM OF 1929 ELEVATIONS SHOWN TO THE NEAREST METER

THIS MAP COMPLIES WITH NATIONAL MAP ACCURACY STANDARDS

Meters	Feet	★   MN	1	2	3
1 2	3.2808 6.5617	GN	4		5
3	9.8425				
4	13.1234	4½°	6	7	8
5	16.4042	0°18′ 80 MILS			
b 7	19.6850	5 MILS			
,	22.9659 26.2467		1		
ĝ	29.5276		2		
10	32.8084			erokee V	
To convert meters to feet multiply by 3.2808  To convert feet to meters multiply by 0.3048		UTM grid convergence (GN) and 1983 magnetic declination (MN) at center of map Diagram is approximate	nd 1983 magnetic 6 Russellville 7 Conway genter of map		untan

FOR SALE BY U.S. GEOLOGICAL SURVEY, DENVER COLORADO 80225 OR RESTON, VIRGINIA 22092

## Topographic Map Symbols

Primary highway, hard surface		
Secondary highway, hard surface		<u> </u>
Light duty road, principal street, hard or improved surface $\ldots$	-	
Other road or street; trail		
Route marker: Interstate; U.S.; State		$\mathcal{I}$
Railroad: standard gage; narrow gage		
Bridge; overpass; underpass	<del>+ k</del>	<del></del>  -
Tunnel: road; railroad	<del></del>	$\rightarrow \rightarrow - \leftarrow \rightarrow$
Built up area; locality; elevation		• 155
Airport; landing field; landing strip	maghine	
National boundary		
State boundary		
County boundary		
National or State reservation boundary		
Land grant boundary		
U.S. public lands survey: range, township; section		
Range, township; section line: protracted		
Power transmission line; pipeline		
Dam; dam with lock		0
Cemetery; building		
Windmill; water well; spring	<b>*</b> 0	0~
Mine shaft; adit or cave; mine, quarry; gravel pit	<b>■</b> →	× ×
Campground; picnic area; U.S. location monument	¥ *	
Ruins; cliff dwelling	[]	_
Distorted surface: strip mine, lava; sand		
Contours: index; intermediate; supplementary	/	
Bathymetric contours: index; intermediate		_
Stream, lake: perennial; intermittent	$\sim$	~
Rapids, large and small; falls, large and small		1
Area to be submerged; marsh, swamp		the Alte
	NAME AND ADDRESS OF THE OWNER.	