


New Hampshire coordinate system (transverse Mercator) Blue 1000-meter Universal Transverse Mercator ticks, zone 19

North American Datum of 1983 (NAD 83) is shown by dashed corner ticks The values of the shift between NAD 27 and NAD 83 for 7.5-minute intersections are obtainable from National Geodetic Survey NADCON software Non-National Forest System lands within the National Forest Inholdings may exist in other National or State reservations

This map is not a legal land line or ownership document. Public lands are subject to change and leasing, and may have access restrictions; check with local offices. Obtain permission before entering private lands

UTM GRID AND 1997 MAGNETIC NORTH DECLINATION AT CENTER OF SHEET

.

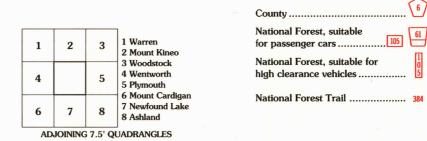



CONTOUR INTERVAL 40 FEET

SUPPLEMENTARY CONTOUR INTERVAL 20 FEET

NATIONAL GEODETIC VERTICAL DATUM OF 1929

TO CONVERT FROM FEET TO METERS, MULTIPLY BY 0.3048





6

. 105 61