

Skowhegan

44069-E1-TM-100

1:100 000-scale metric topographic map




## 30 X 60 MINUTE QUADRANGLE

- SHOWING
- in meters

  Highways, roads and other

Contours and elevations

- Highways, roads and other manmade structures
- Water features
- Woodland areas
- Geographic names



PHOTOINSPECTED 1988

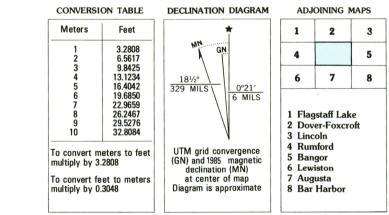
Produced by the United States Geological Survey
Compiled from USGS 1:24 000 and 1:62 500-scale topographic
maps dated 1955-1982. Planimetry revised from
aerial photographs taken 1979 and other source
data. Revised information not field checked. Map edited 1985
1927 North American Datum (NAD 27). Projection and
10 000-meter grid: Universal Transverse Mercator, zone 19
25 000-foot ticks: Maine coordinate system, west and

The difference between NAD 27 and North American Datum of 1983 (NAD 83) is too small to show at this scale. The values of the shift between the datums for 7.5-minute intersections are given in USGS Bulletin 1875


There may be private inholdings within the boundaries of the National or State reservations shown on this map

the National or State reservations shown on this may map photoinspected using 1988 photographs No major culture or drainage changes found CONTOUR INTERVAL 10 METERS NATIONAL GEODETIC VERTICAL DATUM OF 1929 ELEVATIONS SHOWN TO THE NEAREST METER

THIS MAP COMPLIES WITH NATIONAL MAP ACCURACY STANDARDS



FOR SALE BY U. S. GEOLOGICAL SURVEY DENVER, COLORADO 80225, OR RESTON, VIRGINIA 22092



raphic Map Symbo

Secondary highway, hard surface
Light duty road, principal street, hard or improved surface
Other road or street; trail
Route marker: Interstate; U.S.; State
Railroad: standard gage; narrow gage
Bridge; overpass; underpass
Tunnel: road; railroad
Built up area; locality; elevation
Airport; landing field; landing strip
National boundary
County boundary
County boundary
Land grant boundary
U.S. public lands survey: range, township; section
Range, township; section line; protracted
Power transmission line; pipeline
Dam; dam with lock
Cemetery; building
Windmill; water well; spring
Mine shaft; adit or cave; mine, quarry; gravel pit
Campground; picnic area; U.S. location monument
Ruins; cliff dwelling
Distorted surface: strip mine, lava; sand
Contours: index; intermediate; supplementary
Bathymetric contours: index; intermediate
Stream, lake: perennial; intermittent
Rapids, large and small; falls, large and small
Area to be submerged; marsh, swamp

A pamphlet describing topographic maps is available on request