WISCONSIN DELLS, WISCONSIN

INTERIOR-GEOLOGICAL SURVEY, RESTON, VIRGINIA-1991



 KILOMETERS 1
 0
 1
 2
 3
 4
 5
 6
 7
 8
 9
 10
 11
 12
 13
 14
 15
 16
 17
 18
 19
 20

 MILES 1
 0
 1
 2
 3
 4
 5
 6
 7
 8
 9
 10
 11
 12
 13
 14
 15
 16
 17
 18
 19
 20

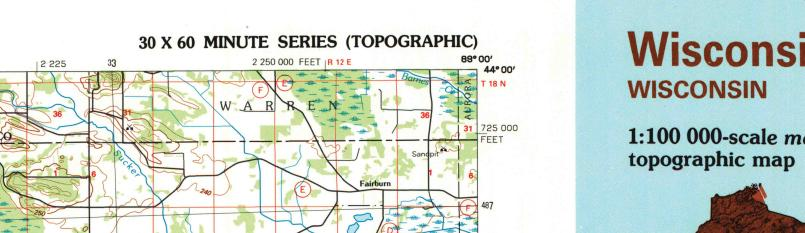
 MILES 1
 0
 1
 2
 3
 4
 5
 6
 7
 8
 9
 10
 11
 12
 13
 14
 15
 16
 17
 18
 19
 20

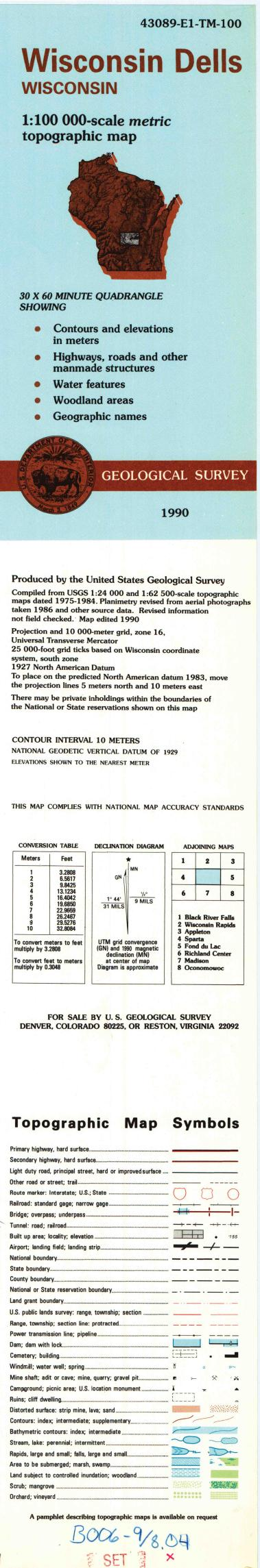
 MILES 1
 0
 1
 2
 3
 4
 5
 6
 7
 8
 9
 10
 11
 12

 SCALE 1:100 000
 1000 0
 5000
 10 00
 10 00
 20 000 METERS


 1 CENTIMETER ON THE MAP REPRESENTS 1 KILOMETER ON THE GROUND
 5000 0
 10 000
 20 000
 20 000 METERS

 13
 CONTOUR INTERVAL 10 METERS
 5000 0
 10 000
 20 000
 30 000
 40 000
 50 000
 60 000
 70 000 FEET



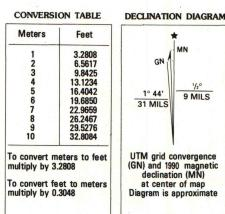


- Contours and elevations in meters
- Water features



not field checked. Map edited 1990

CONTOUR INTERVAL 10 METERS NATIONAL GEODETIC VERTICAL DATUM OF 1929 ELEVATIONS SHOWN TO THE NEAREST METER



	Primary highway, hard surface
	Secondary highway, hard surface
	Light duty road, principal street, hard or improved surface
	Other road or street; trail
	Route marker: Interstate; U.S.; State
	Railroad: standard gage; narrow gage
	Bridge; overpass; underpass
-	Tunnel: road; railroad
	Built up area; locality; elevation
	Airport; landing field; landing strip
	National boundary
	State boundary
	County boundary
	National or State reservation boundary
	Land grant boundary
	U.S. public lands survey: range, township; section
	Range, township; section line: protracted
	Power transmission line; pipeline
	Dam; dam with lock
	Cemetery; building
	Windmill; water well; spring
	Mine shaft; adit or cave; mine, quarry; gravel pit
	Campground; picnic area; U.S. location monument
	Ruins; cliff dwelling
	Distorted surface: strip mine, lava; sand
	Contours: index; intermediate; supplementary
	Bathymetric contours: index; intermediate
	Stream, lake: perennial; intermittent
	Rapids, large and small; falls, large and small
	Area to be submerged; marsh, swamp
	Land subject to controlled inundation; woodland
	Scrub; mangrove
	Orchard; vineyard
	A pamphlet describing topographic maps is ava



15' <sup>3</sup>2 | 2 200

R 11 F

WISCONSIN DELLS, WISCONSIN 43089-E1-TM-100 1990

4-644

U.S. Regional Depository Copy DO NOT DISCA