



0° 44' 13 MILS

0° 7′ 2 MILS


UTM GRID AND 2015 MAGNETIC NORTH DECLINATION AT CENTER OF SHEET

U.S. National Grid

100,000-m Square ID

Grid Zone Designatio 15S

WC 42 00

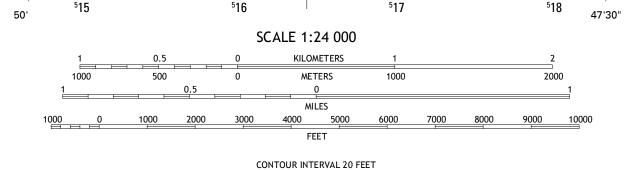


92°52'30"



This map is not a legal document. Boundaries may be generalized for this map scale. Private lands within government reservations may not be shown. Obtain permission before entering private lands.

ImageryNAIP, June 20	12
Roads HERE, ©20	13
NamesGNIS, 20	13
HydrographyNational Hydrography Dataset, 20	12
ContoursNational Elevation Dataset, 20	05
BoundariesMultiple sources; see metadata file 1972 - 20	14
Public Land Survey SystemBLM, 20	11



NORTH AMERICAN VERTICAL DATUM OF 1988

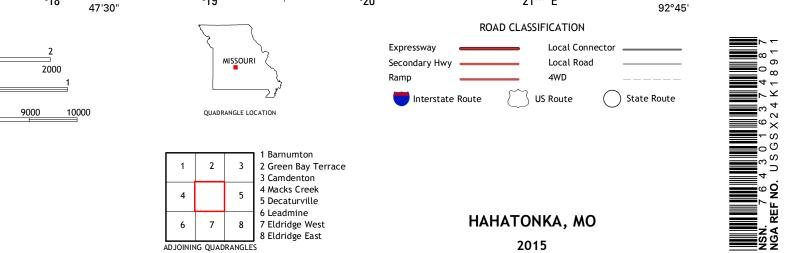
This map was produced to conform with the

National Geospatial Program US Topo Product Standard, 2011. A metadata file associated with this product is draft version 0.6.18

⁵17

⁵16

⁵15



⁵20

⁵19

⁵21^{000m}E