

38°30'

116°45'

⁵22

Produced by the United States Geological Survey North American Datum of 1983 (NAD83) World Geodetic System of 1984 (WGS84). Projection and 1 000-meter grid: Universal Transverse Mercator, Zone 11S 10 000-foot ticks: Nevada Coordinate System of 1983 (central Zone) zone)

1 620 000 FEET 523

⁵24

0° 12′ 3 MILS

U.S. National Grid


100,000-m Square ID

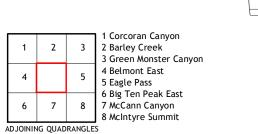
NC

Grid Zone Designatio

This map is not a legal document. Boundaries may be generalized for this map scale. Private lands within government reservations may not be shown. Obtain permission before entering private lands.

| ImageryNAIP, | August | 2013 |
|---|-------------|--------|
| Roads | HERE, (| ©2013 |
| Roads within US Forest Service Lands | FSTopo | Data |
| with limited Forest Service updates, 2013 | | |
| Names | GNIS | , 2013 |
| HydrographyNational Hydrography | Dataset, | 2013 |
| ContoursRational Elevation | Dataset, | 2001 |
| BoundariesMultiple sources; see metadata | file 1972 · | 2014 |
| Public Land Survey System | BLM, | 2011 |





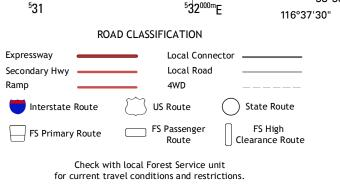
⁵30

QUADRANGLE LOCATION

⁵**3**1

Expressway

Ramp



2014

ELKHORN CANYON, NV

0 0 9 0 0 9 0 0 9

- γ Ω

NSN. 7643016385 NSN. 7643016385 NGA REF NO. US GS X 24 K 1