



4° 1′ 71 MILS

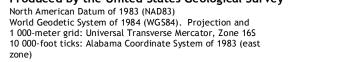
0° 41′ 12 MILS

UTM GRID AND 2014 MAGNETIC NORTH DECLINATION AT CENTER OF SHEET

U.S. National Grid 100,000-m Square ID

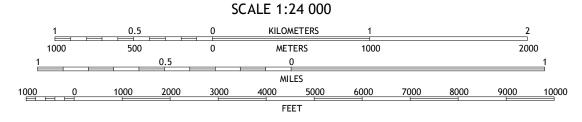
FD

Grid Zone Designation 165



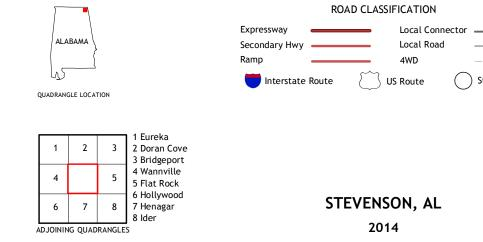
This map is not a legal document. Boundaries may be generalized for this map scale. Private lands within government reservations may not be shown. Obtain permission before entering private lands.

Imagery	NAIP,	December	2013
Roads		HERE,	©2013
Names		GNIS,	2013
HydrographyNational	Hydrograph	y Dataset,	2013
ContoursNationa	al Elevation	Dataset,	2008
BoundariesMultiple sources; s	ee metadat	a file 1972	- 2013



CONTOUR INTERVAL 20 FEET NORTH AMERICAN VERTICAL DATUM OF 1988

This map was produced to conform with the National Geospatial Program US Topo Product Standard, 2011. A metadata file associated with this product is draft version 0.6.16



612

61[|]1

47'30"

NSN. 7643016352606

34°45'

61**4**000mE 85°45'

State Route

900-

⁶13