

Produced by the United States Geological Survey

2° 26' 43 MILS

0° 18′ 5 MILS

UTM GRID AND 2014 MAGNETIC NORTH DECLINATION AT CENTER OF SHEET

U.S. National Grid

100,000-m Square ID

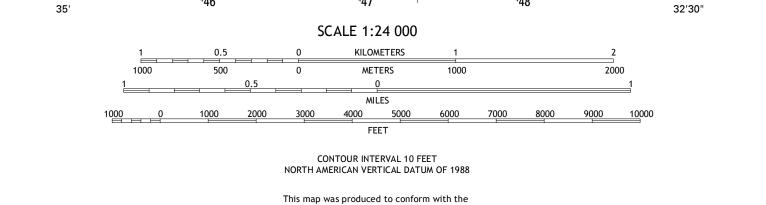
DA


Grid Zone Designation 16S

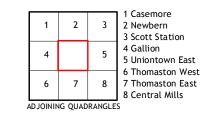
North American Datum of 1983 (NAD83) World Geodetic System of 1984 (WGS84). Projection and 1 000-meter grid: Universal Transverse Mercator, Zone 16S 10 000-foot ticks: Alabama Coordinate System of 1983 (west zone)

This map is not a legal document. Boundaries may be generalized for this map scale. Private lands within government reservations may not be shown. Obtain permission before entering private lands.

Imagery	NAIP,	September	2013
Roads		HERE,	©2013
Names		GNIS,	2013
HydrographyNational	Hydrograp	hy Dataset,	2013
ContoursNation	nal Elevatio	on Dataset,	2007
BoundariesMultiple sources;	see metada	ata file 1972	- 2013







ALABAMA

QUADRANGLE LOCATION

ROAD CLASSIFICATION Local Connector 🗕 Expressway Secondary Hwy Local Road ____ Ramp 4WD US Route State Route lnterstate Route

ດ າ

6 3 7 6 3 7

0 4 0 0

NSN: 76430163524K4

