



5° 27´ 97 MILS

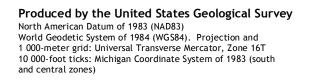
0° 39′ 12 MILS

U.S. National Grid

100,000-m Square ID

EP


Grid Zone Designation 16T



43°45'

This map is not a legal document. Boundaries may be generalized for this map scale. Private lands within government reservations may not be shown. Obtain permission before entering private lands.

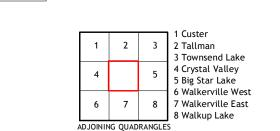
ImageryNAIP, June 2012	
Roads HERE, ©2013	
Roads within US Forest Service LandsFSTopo Data	
with limited Forest Service updates, 2013	
NamesGNIS, 2013	
HydrographyNational Hydrography Dataset, 2012	
Contours Dational Elevation Dataset, 2006	
BoundariesMultiple sources; see metadata file 1972 - 2013	
Public Land Survey SystemBLM, 2011	



This map was produced to conform with the National Geospatial Program US Topo Product Standard, 2011. A metadata file associated with this product is draft version 0.6.16

5**76**

⁵75

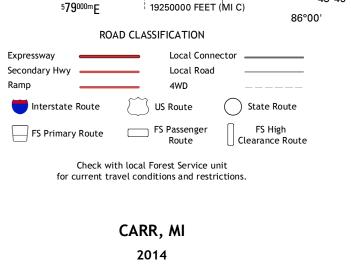


578

MCHIGAN

QUADRANGLE LOCATION

Ramp



43°45'

8 0 8 3 6 5

NSN. 7 6 4 3 0 1 6 3 7 NGA REF NO. US GS X 2 4 K