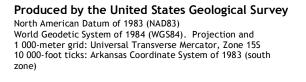


34°30' 93°52'30"

4**20**





750 000 FEET 421

4**22**

423

1° 41 ´ 30 MILS

GN

L UTM GRID AND 2014 MAGNETIC NORTH DECLINATION AT CENTER OF SHEET

U.S. National Grid

VU

Grid Zone Designation 15S

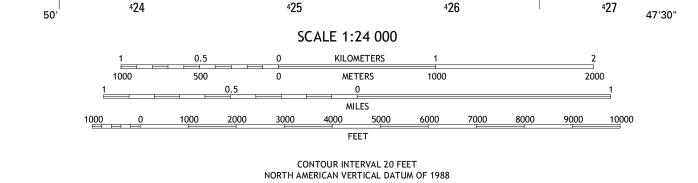
100,000-m Square II

0° 28 ′ 8 MILS

424

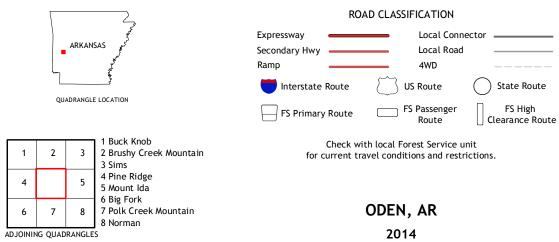
This map is not a legal document. Boundaries may be generalized for this map scale. Private lands within government reservations may not be shown. Obtain permission before entering private lands.

ImageryNAIP, June 2010 - July 2010
Roads HERE, ©2013
Roads within US Forest Service LandsFSTopo Data
with limited Forest Service updates, 2013
NamesGNIS, 2013
HydrographyNational Hydrography Dataset, 2010
ContoursNational Elevation Dataset, 2002
BoundariesMultiple sources; see metadata file 1972 - 2013
Public Land Survey SystemBLM, 2011



426

This map was produced to conform with the National Geospatial Program US Topo Product Standard, 2011. A metadata file associated with this product is draft version 0.6.16



429

792

428

