



<u>5° 10′</u> 92 MILS

1° 39 29 MILS

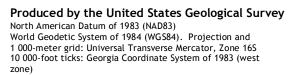
UTM GRID AND 2014 MAGNETIC NORTH DECLINATION AT CENTER OF SHEET

U.S. National Grid

100,000-m Square II

GC

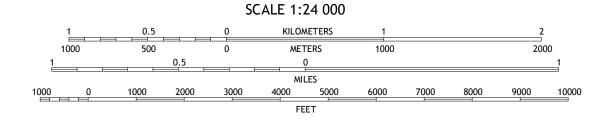
Grid Zone Designation 16S



84°07'30"

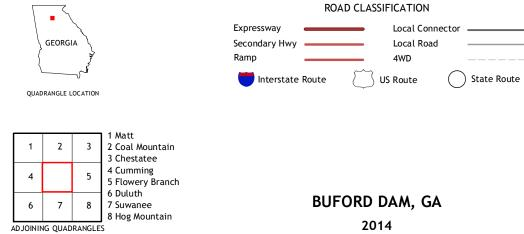
This map is not a legal document. Boundaries may be generalized for this map scale. Private lands within government reservations may not be shown. Obtain permission before entering private lands.

ImageryNAIP, August 20)10
Roads HERE, ©20)13
NamesGNIS, 20)13
HydrographyNational Hydrography Dataset, 20)10
ContoursNational Elevation Dataset, 20)10
BoundariesMultiple sources; see metadata file 1972 - 20)13



CONTOUR INTERVAL 20 FEET NORTH AMERICAN VERTICAL DATUM OF 1988

This map was produced to conform with the National Geospatial Program US Topo Product Standard, 2011. A metadata file associated with this product is draft version 0.6.16



774

776000mE

84°00'