

Produced by the United States Geological Survey North American Datum of 1983 (NAD83) World Geodetic System of 1984 (WGS84). Projection and 1 000-meter grid: Universal Transverse Mercator, Zone 13S 10 000-foot ticks: New Mexico Coordinate System of 1983 (west Zone) zone)

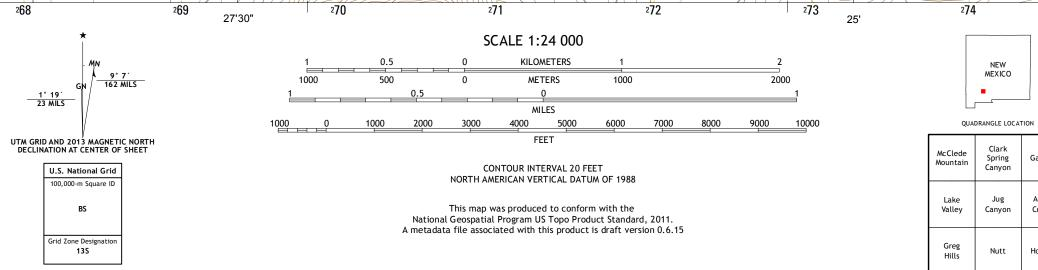
1° 19′ 23 MILS


²66

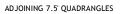
107°30'

This map is not a legal document. Boundaries may be generalized for this map scale. Private lands within government reservations may not be shown. Obtain permission before entering private lands.

Imagery	NAIP, May 2011
Roads	©2006-2013 TomTom
Names	GNIS, 2013
Hydrography	National Hydrography Dataset, 2011
Contours	National Elevation Dataset, 2001
Boundaries	Census, IBWC, IBC, USGS, 1972 - 2012
Public Land Survey Syst	.emBLM, 2011







Garfield

Arroyo Cuervo

Hockett