

This map is not a legal document. Boundaries may be generalized for this map scale. Private lands within government reservations may not be shown. Obtain permission before entering private lands.

zone)

Imagery	NAIP, May 2011
Roads	©2006-2013 TomTom
Names	GNIS, 2013
Hydrography	National Hydrography Dataset, 2011
Contours	National Elevation Dataset, 2002
Boundaries	Census, IBWC, IBC, USGS, 1972 - 2012
Public Land Survey Sys	temBLM, 2011

nap scale. Private lands within government be shown. Obtain permission before 5.	
NAIP, May 2011	
©2006-2013 TomTom	

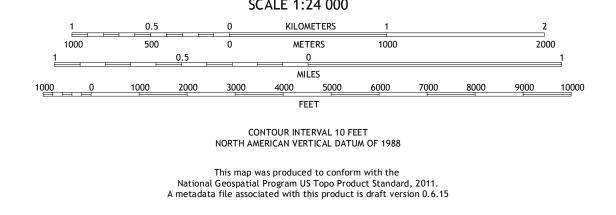
0° 55 ′ 16 MILS

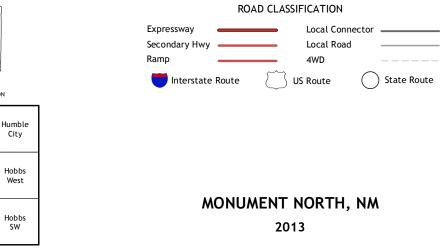
UTM GRID AND 2013 MAGNETIC NORTH DECLINATION AT CENTER OF SHEET

> U.S. National Grid 100,000-m Square ID

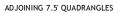
> > FS

Grid Zone Designation 13S





663000mE



QUADRANGLE LOCATION

Lovington SE

Monument North

Monument South

ovington

SW

Ironhouse Draw

onument

SW

32°37'30"

103° 15'