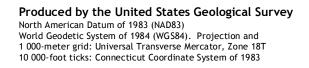


41°15' 73°22'30"





830 000 FEET

638

MN 13° 29' 240 MILS

1° 7´ 20 MILS

UTM GRID AND 2015 MAGNETIC NORTH DECLINATION AT CENTER OF SHEET

U.S. National Grid

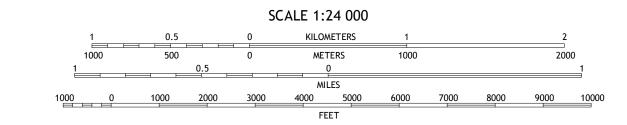
100,000-m Square ID

XL

Grid Zone Designatio 18T

This map is not a legal document. Boundaries may be generalized for this map scale. Private lands within government reservations may not be shown. Obtain permission before entering private lands.

Imagery	NAIP, July 2014
Roads	HERE, ©2013 - 2014
Names	GNIS, 2015
Hydrography	National Hydrography Dataset, 2014
Contours	National Elevation Dataset, 2012
BoundariesMu	ltiple sources; see metadata file 1972 - 2015

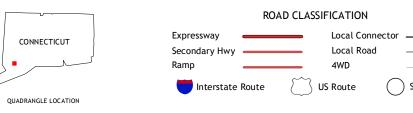


CONTOUR INTERVAL 10 FEET NORTH AMERICAN VERTICAL DATUM OF 1988


This map was produced to conform with the National Geospatial Program US Topo Product Standard, 2011. A metadata file associated with this product is draft version 0.6.18

641

642



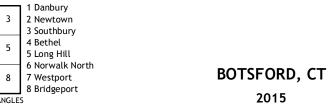
645



17'30"

644

ADJOINING QUADRANGLES





41°15'

73°15'

State Route

646000mE

2015