

32°30'

95°00'

Produced by the United States Geological Survey North American Datum of 1983 (NAD83) World Geodetic System of 1984 (WGS84). Projection and 1 000-meter grid: Universal Transverse Mercator, Zone 155 10 000-foot ticks: Texas Coordinate System of 1983 (north central zone)

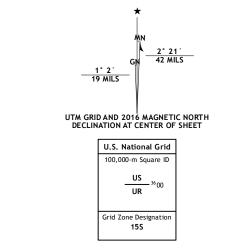
3 050 000 FEET | 3**13**

³14

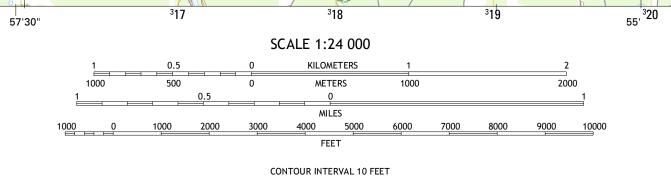
This map is not a legal document. Boundaries may be generalized for this map scale. Private lands within government reservations may not be shown. Obtain permission before entering private lands. ...NAIP, August 2014 Imagery... U.S. Census Bureau, 2014 - 2015GNIS, 2015National Hydrography Dataset, 2014National Elevation Dataset, 2004 Roads... Names.. Hydrography... Contours.....

Boundaries.....Multiple sources; see metadata file 1972 - 2015

Wetlands......FWS National Wetlands Inventory 1977 - 2014



³15



NORTH AMERICAN VERTICAL DATUM OF 1988

This map was produced to conform with the National Geospatial Program US Topo Product Standard, 2011. A metadata file associated with this product is draft version 0.6.19



³22

³23^{000m}E

Local Connector 🗕

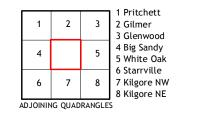
State Route

Local Road

4WD

GLADEWATER, TX

2016



³21

94°52'30"