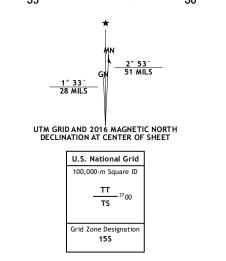
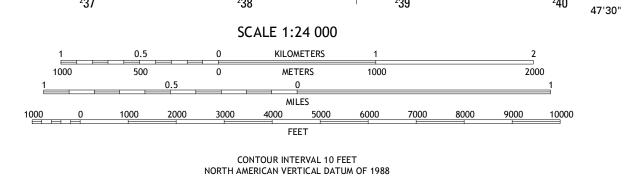



Produced by the United States Geological Survey North American Datum of 1983 (NAD83) World Geodetic System of 1984 (WGS84). Projection and 1 000-meter grid: Universal Transverse Mercator, Zone 15S 10 000-foot ticks: Texas Coordinate System of 1983 (north central grave) central zone)

This map is not a legal document. Boundaries may be generalized for this map scale. Private lands within government reservations may not be shown. Obtain permission before entering private lands.NAIP, August 2014 U.S. Census Bureau, 2014 - 2015GNIS, 2015 Imagery.... Roads..... Names.... Hydrography......National Hydrography Dataset, 2014 Contours.....National Elevation Dataset, 2004 Boundaries......Multiple sources; see metadata file 1972 - 2015 Wetlands......FWS National Wetlands Inventory 1977 - 2014





This map was produced to conform with the National Geospatial Program US Topo Product Standard, 2011. A metadata file associated with this product is draft version 0.6.19



AD JOINING QUADRANGLES



6 6 4 5 7