

31°45' 89°15' ²87

Produced by the United States Geological Survey North American Datum of 1983 (NAD83) World Geodetic System of 1984 (WGS84). Projection and 1 000-meter grid: Universal Transverse Mercator, Zone 16R 10 000-foot ticks: Mississippi Coordinate System of 1983 (east zone)

2**88**

860 000 FEET 289

2**90**

<u>1° 18′</u> 23 MILS G

UTM GRID AND 2015 MAGNETIC NORTH DECLINATION AT CENTER OF SHEET

U.S. National Grid 100,000-m Square ID

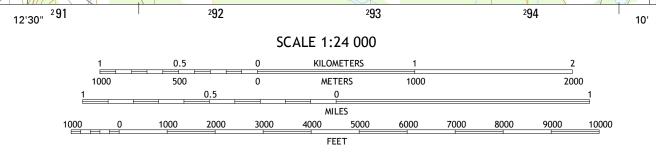
BA

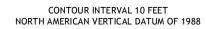
Grid Zone Designatio 16R

1° 9′ 20 MILS

This map is not a legal document. Boundaries may be generalized for this map scale. Private lands within government reservations may not be shown. Obtain permission before entering private lands.

ImageryNAIP,	October	2014
Roads HERE,	©2013 -	2014
Names	GNIS,	2015
HydrographyNational Hydrography	Dataset,	2014
ContoursNational Elevation	Dataset,	2008
BoundariesMultiple sources; see metadata	file 1972 -	2015
Public Land Survey System	BLM,	2015

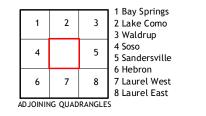




This map was produced to conform with the National Geospatial Program US Topo Product Standard, 2011. A metadata file associated with this product is draft version 0.6.18



2**97**



2**96**

SSISSIP

QUADRANGLE LOCATION

²95

MOSS, MS 2015

2**98**000mE