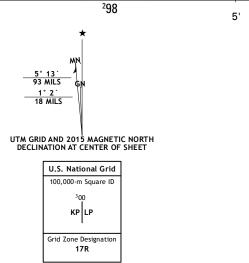
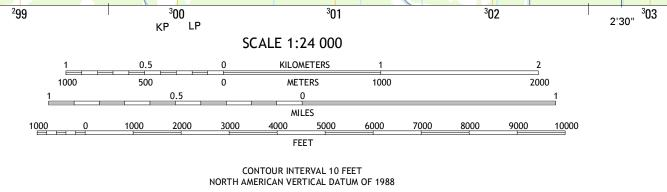


Produced by the United States Geological Survey North American Datum of 1983 (NAD83) World Geodetic System of 1984 (WGS84). Projection and 1 000-meter grid: Universal Transverse Mercator, Zone 17R 10 000-foot ticks: Florida Coordinate System of 1983 (north zone)


This map is not a legal document. Boundaries may be generalized for this map scale. Private lands within government reservations may not be shown. Obtain permission before entering private lands.

	1 /
Roads HERE, ©2013 - 20'	14
NamesGNIS, 207	15
HydrographyNational Hydrography Dataset, 207	13
ContoursNational Elevation Dataset, 20	12
BoundariesMultiple sources; see metadata file 1972 - 207	15
Public Land Survey SystemBLM, 20	15





This map was produced to conform with the National Geospatial Program US Topo Product Standard, 2011. A metadata file associated with this product is draft version 0.6.18



NSN. 7643016360821 NGA REF NO. US GS X 24 K 27342