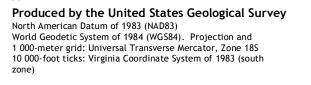


36°37'30" 11740 000 FEET

77°37'30"



2**67**

2**68**

UTM GRID AND 2016 MAGNETIC NORTH DECLINATION AT CENTER OF SHEET

U.S. National Grid 100,000-m Square ID

TF

Grid Zone Designat 18S

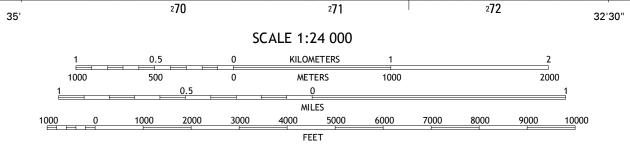
<u>10° 2′</u> 178 MILS

<u>1° 32´</u> 27 MILS

This map is not a legal document. Boundaries may be generalized for this map scale. Private lands within government reservations may not be shown. Obtain permission before entering private lands.

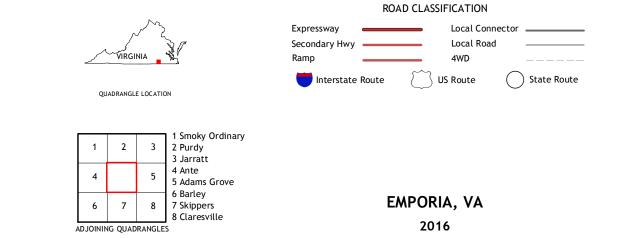
Imagery	NAIP, August	2014
Roads	U.S. Census Bureau, 2015 -	2016
Names	GNIS,	2016
Hydrography	National Hydrography Dataset,	2014
Contours	National Elevation Dataset,	2008
Boundaries	Multiple sources; see metadata file 1972 -	2016

Wetlands......FWS National Wetlands Inventory 1977 - 2014



CONTOUR INTERVAL 10 FEET NORTH AMERICAN VERTICAL DATUM OF 1988

This map was produced to conform with the National Geospatial Program US Topo Product Standard, 2011. A metadata file associated with this product is draft version 0.6.19



2**75**

2**76**000mE

77°30'

NSN. 76430164000708

2**74**

2**73**