



39°52'30"

80°15'





⁵66

⁵67

0° 31′ 9 MILS

UTM GRID AND 2016 MAGNETIC NORTH DECLINATION AT CENTER OF SHEET

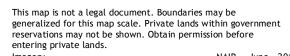
U.S. National Grid

100,000-m Square II

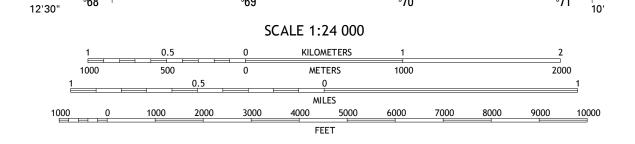
NE

Grid Zone Designation 175

9° 1 ′ 160 MILS



ImageryNAIP, June 2013
Roads U.S. Census Bureau, 2015 - 2016
NamesGNIS, 2016
HydrographyNational Hydrography Dataset, 2013
Contours
BoundariesMultiple sources; see metadata file 1972 - 2016
WetlandsFWS National Wetlands Inventory 1977 - 2014



⁵70

⁵69

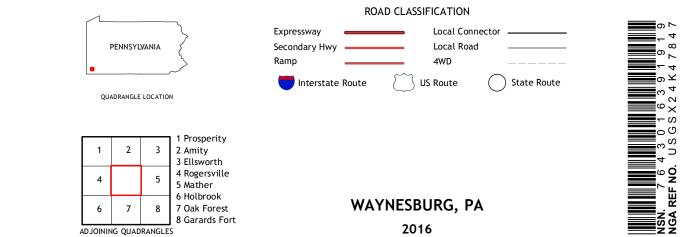
⁵71

⁵**72**

⁵68



This map was produced to conform with the National Geospatial Program US Topo Product Standard, 2011. A metadata file associated with this product is draft version 0.6.19



⁵73