



9° 37' 171 MILS

0° 56′ 17 MILS

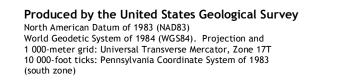
UTM GRID AND 2016 MAGNETIC NORTH DECLINATION AT CENTER OF SHEET

U.S. National Grid

100,000-m Square ID

PF − ⁴⁵00 PE

Grid Zone Designation 17T

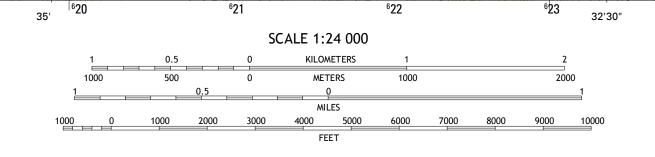


40°37'30"

79°37'30"

This map is not a legal document. Boundaries may be generalized for this map scale. Private lands within government reservations may not be shown. Obtain permission before entering private lands.

ImageryNAIP, June	2013
Roads U.S. Census Bureau, 2015 -	2016
NamesGNIS,	2016
HydrographyNational Hydrography Dataset,	2013
ContoursNational Elevation Dataset,	2010
BoundariesMultiple sources; see metadata file 1972 -	2016
WetlandsFWS National Wetlands Inventory 1977 -	2014



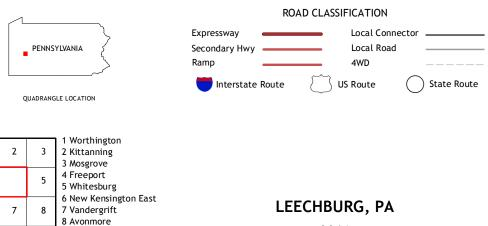
⁶21

⁶20

⁶22

CONTOUR INTERVAL 20 FEET NORTH AMERICAN VERTICAL DATUM OF 1988

This map was produced to conform with the National Geospatial Program US Topo Product Standard, 2011. A metadata file associated with this product is draft version 0.6.19



⁶25

⁶24

ADJOINING QUADRANGLES

2016

⁶26^{000m}E

40°37'30"

NSN. 7643016391554 NGA REF NO. USGSX24K25309

79°30'