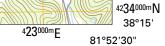


38°15' 413

82°00'





414

1000

4**15** 1 690 000 FEET

UTM GRID AND 2016 MAGNETIC NORTH DECLINATION AT CENTER OF SHEET

U.S. National Grid

100,000-m Square ID

MC

Grid Zone Designation 17S

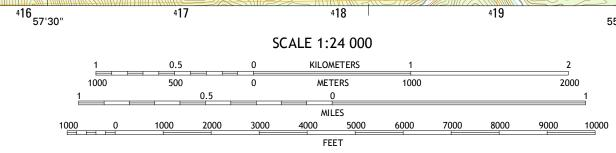
7° 28 / 133 MILS

0° 35′ 10 MILS

This map is not a legal document. Boundaries may be generalized for this map scale. Private lands within government reservations may not be shown. Obtain permission before entering private lands.

ImageryNAIP, December	er 2014
Roads U.S. Census Bureau, 201	5 - 2016
NamesGNIS,	2016
HydrographyNational Hydrography Datase	et, 2014
ContoursNational Elevation Datase	et, 2006
BoundariesMultiple sources; see metadata file 193	72 - 2016

Wetlands......FWS National Wetlands Inventory 1977 - 2014



CONTOUR INTERVAL 20 FEET NORTH AMERICAN VERTICAL DATUM OF 1988

This map was produced to conform with the National Geospatial Program US Topo Product Standard, 2011. A metadata file associated with this product is draft version 0.6.19

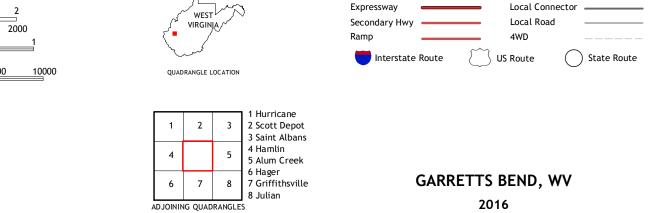
418

419

420

55'

417



422

ROAD CLASSIFICATION

421