

512 2 010 000 FEET 514 517 5**15** 516 50'

<u>8° 8´</u> 144 MILS

0° 7′ 2 MILS

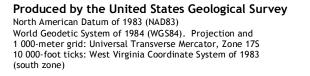
UTM GRID AND 2016 MAGNETIC NORTH DECLINATION AT CENTER OF SHEET

U.S. National Grid

100,000-m Square ID

NB

Grid Zone Designation 17S



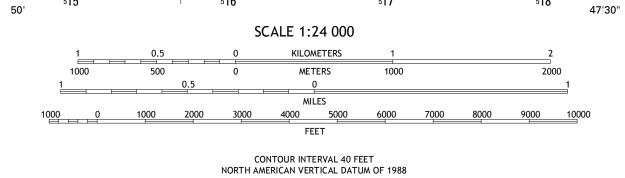
37°37'30"

80°52'30"

This map is not a legal document. Boundaries may be generalized for this map scale. Private lands within government reservations may not be shown. Obtain permission before entering private lands.

Imagery	NAIP, December	2014
Roads	U.S. Census Bureau, 2015 -	2016
Names	GNIS,	2016
Hydrography	National Hydrography Dataset,	2014
Contours	National Elevation Dataset,	2005
Boundaries	Multiple sources; see metadata file 1972 -	2016

Wetlands......FWS National Wetlands Inventory 1977 - 2014



This map was produced to conform with the National Geospatial Program US Topo Product Standard, 2011. A metadata file associated with this product is draft version 0.6.19

5**18**

519

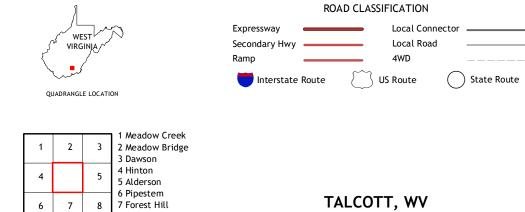
7

ADJOINING QUADRANGLES

8

8 Greenville

6



5**20**

TALCOTT, WV 2016

⁵21^{000m}E

37°37'30"

NSN. 7643016404346

80°45'