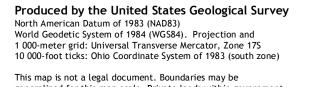


39°30'

81°15'





⁴80

8° 15′ 147 MILS

0°7′ 2 MILS

U.S. National Grid

100,000-m Square II

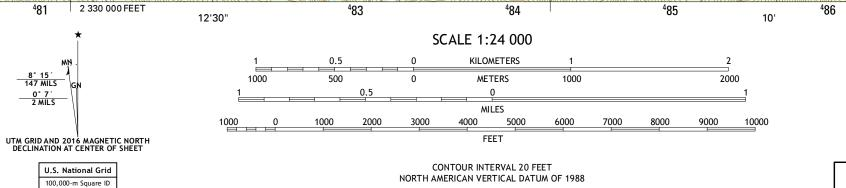
MD

Grid Zone Designati 17S

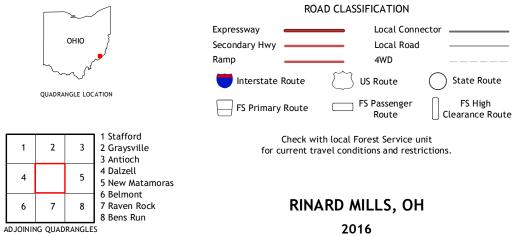
generalized for this map scale. Private lands within government reservations may not be shown. Obtain permission before entering private lands.

⁴79

ImageryNAIP, October 2015	
Roads U.S. Census Bureau, 2015 - 2016	
Roads within US Forest Service LandsFSTopo Data	
with limited Forest Service updates, 2012 - 2016	
NamesGNIS, 2016	
HydrographyNational Hydrography Dataset, 2015	
ContoursNational Elevation Dataset, 2010	
BoundariesMultiple sources; see metadata file 1972 - 2016	
Public Land Survey SystemBLM, 2013	
WetlandsFWS National Wetlands Inventory 1977 - 2014	



This map was produced to conform with the National Geospatial Program US Topo Product Standard, 2011. A metadata file associated with this product is draft version 0.6.19



488^{000m}E

⁴87

